REPORT FOR STRATEGIC PLANNING COMMITTEE

Date of Meeting	29 November 2023		
Application Number	PL/2021/08064		
Site Address	Innox Mills, Stallard Street, Trowbridge, BA14 8HH		
Proposal	Hybrid (full and outline) planning application descriptions (i) & (ii)		
	(i) Outline planning application: the erection of up to 284 dwellings, erection of a convenience store (Class E), erection of up to 872 sqm of new commercial floor space (Class E); and associated access, public realm; and landscaping works.		
	(ii) Full planning application: Erection of convenience store (333 sqm GIA) and 12 No. apartments, part demolition and external works to Innox Mills and change of use to Class E; external works and extension (180 sqm GIA) to Innox Place and change of use to (Class E); external works to Dyehouse and Brewery for as bat mitigation and change of use to a dual use internal market/Class E; demolition of former Cloth Factory Building; and associated access, public realm and landscaping work in commercial courtyard and along the Stallard Street frontage.		
	The listed building consent application proposes internal and external works and part demolition of Innox Mill; internal and external works, and extension to Innox Place. Although a separate application, the issues relevant to the impact upon the listed buildings (Innox Place and Innox Mill) are considered under this report.		
Applicant	Innox Mills Ltd		
Town/Parish Council	TROWBRIDGE		
Electoral Division	Trowbridge Central (Cllr Stewart Palmen)		
Type of application	Outline, Full Planning and associated Listed Building Consent		
Case Officer	Ruaridh O'Donoghue		

Reason for the application being considered by Committee

The application is before the Strategic Planning Committee at the request of Councillor Palmen. His reason is due to the scale of development within the central part of Trowbridge; it is of major interest to the public and therefore should be discussed at the planning committee.

1. Purpose of Report

The purpose of the report is to assess the merits of the proposal against the policies of the development plan and other material considerations and to consider the recommendation that the application be approved.

2. Report Summary

The main issues to be considered are:

- Whether the proposed development is acceptable in principle (CP 1 and 2);
- Whether the proposed development constitutes high quality design (CP 57);
- Whether the proposed development would preserve or enhance the historic environment (CP 58)
- Whether the proposed development would have an acceptable landscape impact (CP 51):
- Whether the proposal makes all the necessary provisions to incentivise sustainable travel choices, provides safe and suitable means of access, sufficient parking and ensuring the proposal does not have a negative effect upon highway safety (CP 60, 61 62 and 64)?;
- Whether the site can be adequately drained without increasing flood risk elsewhere (CP 67);
- Whether there would be any harmful impacts upon protected species or priority habitats (CP 50)?
- Whether there will be any land contamination / air quality issues that would affect the delivery of the site or require suitable mitigation/remediation to protect the surrounding environment and people (CP 55)?
- What planning obligations are required to make the development acceptable in planning terms (CP 3)?
- Are there any viability issues that effect the provision of affordable housing and/or securing of the planning obligations required to make the development acceptable in planning terms?
- Are there any other planning issues raised by the development?

3. Site Description and location

The site of approximately 4.07ha in area (see figure 1 below) is located within Trowbridge Town Parish. The site comprises the whole former Bowyer's site with the exception of Nos. 5-9 Stallard Street.

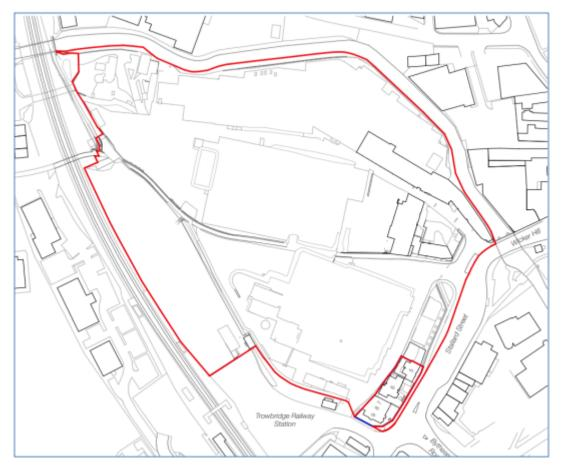


Figure 1 - Site Local Plan

The site lies adjacent to Trowbridge town centre. Trowbridge Railway station and branch line lie to the west of the site with housing and Stallard Recreation Field behind. The River Biss adjoins the western and northern boundary of the site with the industrial parks known as Riverway, The Maltings, Shails Lane lying on the other side of the River Biss along with Hill Street and Kitcheners Court. Stallard Street lies to the east and south of the site which comprises a range of commercial uses with residential units above as well as individual dwellings and blocks of flats.

Running across the site are a couple of public rights of way (PRoW) – TROW73 and TROW72. TROW 73 runs from the site entrance at Innox Place across the site in a diagonal line to the rear of the site linking up with Innox Road. TROW72 runs from the entrance to the site by Innox Place, along the back of No.'s 5-9 Stallard Street linking up with the Station Car Park.

The River Biss (a main river) borders the site and consequently a large part of the site lies within Flood Zone 2 and a smaller part within Zone 3.

Within the site itself lies Innox Mill and Innox Place which are Grade II listed buildings with No,'s 5-8 Stallard Street also at Grade II adjoining the south-eastern boundary. The Brewery and Dyehouse building which are also located on the site are considered to be non-designated heritage assets.

The Trowbridge Conservation Area covers a small section of the site frontage with Stallard Street. The majority of the site, though outside, is considered to be within its setting.

Other heritage assets that are within close proximity to the site include:

- Nos. 50-58 Stallard Street Grade II
- Studley Mill, Stallard Street Grade II
- Town Bridge Grade II
- Malthouse and Outhouse at rear of Nos. 19 and 21 Hill Street Grade II
- Kitcheners Arms, Hill Street Grade II*
- Buildings at the rear of No. 12 Hill Street Grade II

Being a near town centre location, there are a number of other listed buildings along Stallard Street, Hill Street, Fore Street, Wicker Hill and Back Street that are in reasonable proximity to the site such that their settings could be affected by the development.

The western and northern boundaries of the site adjoin the Yellow Zone (Medium Risk) defined in the Trowbridge Bat Mitigation Strategy with the Railway and River Biss Corridor noted as key foraging and commuting routes for bats within the Bath and Broadford on Avon Bat SAC.

The site is identified as having potential contamination from former uses (railways sidings, pie and bacon factories, brewery industry and former cloth mill).

4. Planning History

The site has been subject to numerous applications relating to former uses. These are not considered to be relevant. However, previous permissions for different forms of development have been allowed. These are set out below.

Reference	Description	Decision
W/09/00582/FUL	Redevelopment of the former factory site to provide new campus for Wiltshire College comprising college buildings, theatre, sports hall, all-weather sports pitch, car parking and ancillary open spaces	Withdrawn
W/11/02689/FUL	Demolition and alteration of existing buildings and structures for a comprehensive redevelopment of the site comprising a cinema (Use Class D2), food and drink floorspace (Use A3/A4), and food superstore (Use Class A1), together with associated car parking, new access and landscaping	Refused
W/11/02690/LBC	Demolition and alteration of existing buildings and structures for a comprehensive redevelopment of the site comprising a cinema (Use Class D2), food and drink floorspace (Use A3/A4) and food superstore (Use Class A1), together with associated car parking, new access and landscaping	Approved with conditions
W/12/02299/FUL	Demolition and alteration of existing buildings and structures for a comprehensive redevelopment of the site comprising a food store (Use Class A1), non-food retail units (Use Class A1), leisure floorspace (Use Class D2), food and drink floorspace (Use Class A3/A4), and associated petrol filling station (sui	Approved with conditions

	generis) together with associated car parking, new access and landscaping	
W/12/02300/LBC	Demolition and alteration of existing buildings and structures for a comprehensive redevelopment of the site comprising a food store (Use Class A1), non-food retail units (Use Class A1), leisure floorspace (Use Class D2), food and drink floorspace (Use Class A3/A4), and associated petrol filling station (sui generis) together with associated car parking, new access and landscaping	Approved with conditions

The former Bowyer's factory was closed in 2008 by the then owners, Northern Foods. Wiltshire College submitted an application (W/09/00582/FUL) to relocate there existing Trowbridge campus onto the site. However, due to a lack of committed funding from the Learning Skills Council this application was withdrawn. The site was then purchased by Morrisons who secured planning permission for the re-development of the site for two alternative schemes for a supermarket with ancillary leisure uses in 2013 and 2014 (Refs: W/11/02689/FUL & W/12/02299/FUL). Following changes in the retailing marketplace, which reduced demand for large format stores, Morrisons decided not to proceed with the implementation of these permissions. Furthermore, the development of St Stephans Place which had delivered a cinema for Trowbridge took up the demand in that respect.

With regards the above permissions by Morrisons, it is useful to set out what masterplan was approved for the last approval on the site (W/12/02299/FUL). Although lapsed, this gives an indication as to what layout and form of development was previously considered acceptable by the Planning Committee. See figure 2 below which shows the scheme that was centred around a large Morrisons supermarket with petrol station. The ancillary leisure uses are on the right-hand side.

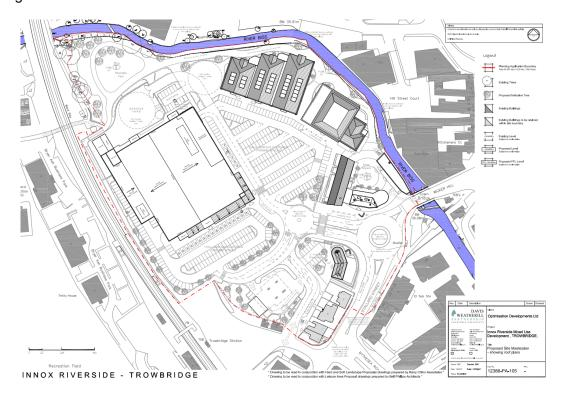


Figure 2 – Masterplan for W/12/02299/FUL

Following the demolition of the 20th Century factory buildings the site was subsequently sold to the applicant in 2016.

5. The Proposal

The proposal is a hybrid (full and outline) planning application. The area of the site that is covered by the full and outline aspects of the proposal can be seen in figure 2 below. The development description for the site is as follows:

- (i) Outline planning application: the erection of up to 284 dwellings, erection of a convenience store (Class E), erection of up to 872 sqm of new commercial floor space (Class E); and associated access, public realm; and landscaping works.
- (ii) Full planning application: Erection of convenience store (333 sqm GIA) and 12 No. apartments, part demolition and external works to Innox Mills and change of use to Class E; external works and extension (180 sqm GIA) to Innox Place and change of use to (Class E); external works to Dyehouse and Brewery for as bat mitigation and change of use to a dual use internal market/Class E; demolition of former Cloth Factory Building; and associated access, public realm and landscaping work in commercial courtyard and along the Stallard Street frontage.

The listed building consent application proposes internal and external works and part demolition of Innox Mill; internal and external works, and extension to Innox Place. Although a separate application, the issues relevant to the impact upon the listed buildings (Innox Place and Innox Mill) are considered under this report.

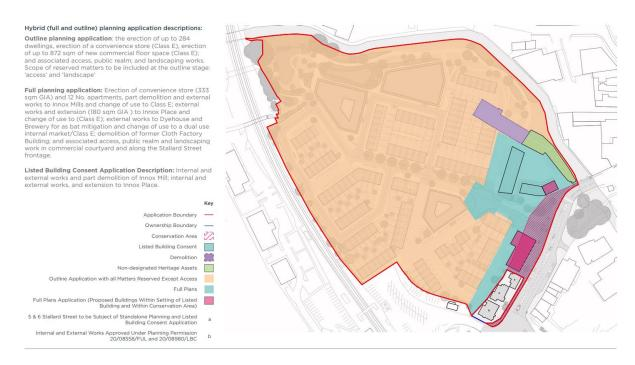


Figure 3 – The area covered by the FULL and OUT application.

The application has been accompanied by the following documents:

- Affordable Housing Statement: Knight Frank
- Air Quality Assessment: Entran
- Arboricultural Report: Silverback
- Archaeology Statement: Amour Heritage
- Condition Survey of Listed Buildings: Campbell Reith
- Construction Transport Management Plan: MWT
- Design and Access Statement: Keep
- Ecology Report (including Biodiversity Net Gain report): Engain
- Flood Risk Assessment and Drainage Strategy: Campbell Reith
- Flood Risk Sequential Test Statement: Knight Frank
- Heritage Statement: Amour Heritage
- Landscape Strategy: GLA
- Land Quality Statement: Campbell Reith
- Noise Assessment: Entran
- Planning Statement: PlanningSphere
- Statement of Community Engagement: Cadence PR
- Transport Assessment: MWT
- Travel Plans (Residential and Commercial): MWT
- Waste Minimisation Statement: PlanningSphere
- Accommodation Schedule: Keep
- Viability Statement: Knight Frank (NB. to be submitted post-submission)

The Design and Access Statement (DAS) provides an in-depth description of the proposals across the site. Noting this is a hybrid application the DAS covers a design and landscape strategy for the outline element, accompanied by parameter plans (see Section 5, 6 and 7) and detailed discussions and plan for the full element (see section 8 and 9).

In summary, this is first and foremost a regeneration scheme offering the potential to deliver significant benefits to the town, economically, environmentally and socially. Housing would underpin the other mix of uses proposed for the site which is not uncommon on brownfield sites such as this where residential development is usually required to enable the other uses to come forward from a viability perspective. That said, the scheme would deliver 4,078 sqm GIA of commercial floor space.

It would be delivered in a phased manner to ensure that the site can become active as early as possible and to ensure that the development remains viable with income generated through each phase of the build. There would be 7 phases (see figure 4 below) and each phase of development would broadly but not entirely correspond with a particular character area identified within the DAS (see page 72).

The first phase would comprise the front section of the site. Moving in a roughly clockwise direction, the other 6 phases would follow. At certain points throughout the build the heritage assets on the site would be restored and made fit for occupation. This would safeguard the implementation of the repair and restoration works to the heritage assets to ensure this part of the proposal is delivered and not left.

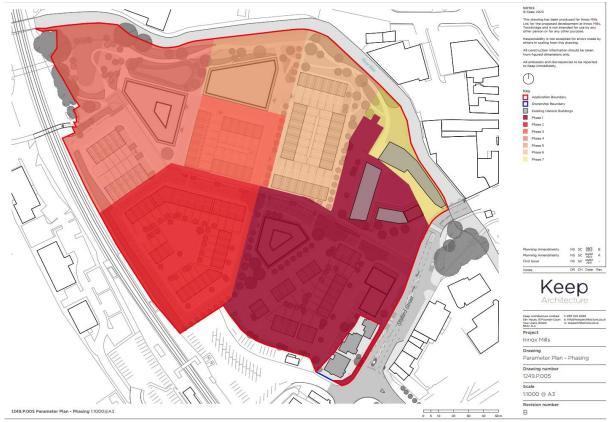


Figure 4 – Phasing Plan

The illustrative masterplan for the site is shown at figure 5. This seeks to show a possible layout for the proposal including the outline elements, to demonstrate how the scheme could fit on the site in an acceptable and policy compliant manner. As mentioned above, the site would be delivering a significant amount of commercial floor space (see table 1 below).

Building	Proposed Use	Floor Area sqm GIA
New build (Block A)	Flexible Commercial (Class E)	133
New build (Block B)	Flexible Commercial Class E	712
New build (Block C)	Flexible Commercial (Class E)	160
Innox Mill	Coworking (Class E)	1,320
Innox Place	Coworking (Class E)	295
Innox Place Extension	Ancillary Café (Class E)	180
Dyehouse	Indoor Market / Flexible Commercial (Class E)	439
Brewery	Indoor Market / Flexible Commercial (Class E) / Bat Mitigation	839
Total		4,078

Table 1 - Commercial Floor Space

The above table shows where this commercial space is to be delivered throughout the site and therefore, it is useful to read it in conjunction with the illustrative masterplan (figure 5) shown below.



Figure 5 - Illustrative Masterplan

The masterplan above is not fixed (insofar as the outline proposals are concerned) but it gives an indication of the different character areas that are intended to be brought about by the development as set out in the DAS. From this plan and in conjunction with the DAS, the following points are a very brief overview of the proposals:

- A riverside park is to be formed alongside the river Biss that would contain public open space, play space, drainage attenuation, landscape and ecological buffers.
- Housing would be delivered predominantly in terrace form with the western side by the railway line being more traditional and reflecting the character of Bradford and Innox Road (referred to as The Sidings in the DAS).
- The block of housing behind Stallard Street would be reflective in character and scale of those listed properties that front Stallard Street (referred to in the DAS as Bowyers Place).
- The northern blocks of housing to the west of Innox Mill would be terraced but of a more contemporary design reflective of the existing and former mill buildings that occupy/occupied the site (referred to as The Mill Quarter in the DAS).
- These blocks of houses would be broken up by taller focal buildings that would comprise of some active ground floor uses (commercial) with a focus on flats above.
- The two northern blocks of flats would share the character of 'The Mill Quarter' along with the central block as they would be reflective of the former industrial buildings on the site.
- Innox Square and The Old Chapel would be formed primarily from the retained buildings on the site (with some modest extension) and would provide the commercial focus of the development with a range of uses (e.g., retail to food and beverage outlets).
- A corner building is proposed on Stallard Street that would provide a focal point at the entrance to the site. This building is informed by the scale, proportions and character of

the listed buildings on Stallard Street that lie to its southwest. It would comprise a convenience store at ground floor with 12 flats above.

- Vehicular access would be formed off Stallard Street at the existing vehicular access point into the site (opposite 58 Stallard Street). Pedestrian and cycle access would also be formed at this existing access point along with connections through to Trowbridge Train Station and onto the wider strategic path leading to the Kennet and Avon Canal Towpath (National Cycle Route 4).
- Other elements of the proposal beyond the buildings would be designed in a reflective manner to compliment the former uses of the site e.g., hard landscaping is to include some weaving patterns in the blockwork to reflect the former cloth making industries of the site.

Save for the elements subject of the full application and the access proposals on the outline application, the plan and commentary in the DAS is not set in stone. However, it provides a good framework for any future reserved matters applications that are submitted for the outline part of the site. Accordingly – and on the assumption that planning permission is given – it would be prudent to ensure that the development is carried out in general accordance with the DAS to ensure the development comes forward in line with the masterplan principles outlined at this stage. This would be conditioned.

Noting that figure 4 above is indicative, there are a number of elements that do need 'fixing' at this stage with regards to the outline part of the site, such as, landscape and ecological buffers, an 8m easement for the River Biss as an EA Main River, access, land use and buildings heights. To this end, a number of parameters plans have been submitted in respect of the outline part of the proposal to deal with such matters (see figures 6 and 7 below). These parameter plans set the 'fixers' within the site and, if approved as part of this application could not be altered at reserved matters stage (unless a variation to the outline consent is submitted).



Figure 6 - Parameter Plan

On the above plan the building blocks, roads, footpaths, public open spaces and green infrastructure are fixed. Whilst the outline application only includes access in full, with layout, appearance, scale and landscaping left to reserved matters, it is clear from the above that quite a lot of the parameters within these reserved matters are in any event fixed by this plan.



Figure 7 - Access and Land Use Parameters Plan

Turning to the full element of the proposals, these are of course fixed and the DAS sets out in detail, along with separate plans the proposal for the two new buildings – The Old Chapel, an extension to Innox Place and The Gateway Building.

The Gateway Building would be a 4-storey building. The lower ground floor would comprise a retail unit totalling 333m² with access from Stallard Street. The upper ground floor would provide level access from the street to the flats that would sit above the shop. The first and second floors would comprise of 5 flats each and have the same floor area as the ground floor. The third floor would provide 2 flats and is located over just half of the building at the corner with the new street and Stallard Street. This is intended to provide a higher nodal corner which draws focus within the streetscene and also into the new development. Plans and elevations can be seen at figure 8 and 9 respectively.



Figure 8 – Gateway Building Floor Plans

The building is proposed to be constructed out of buff brick, with grey metal framed windows and doors, timber bin and bike store, grey metal coping, and stone walling to match the existing along Stallard Street.

Its scale, height and proportions are taken from the listed buildings on Stallard Street whose rhythm is echoed in the elevations of this new gateway building.

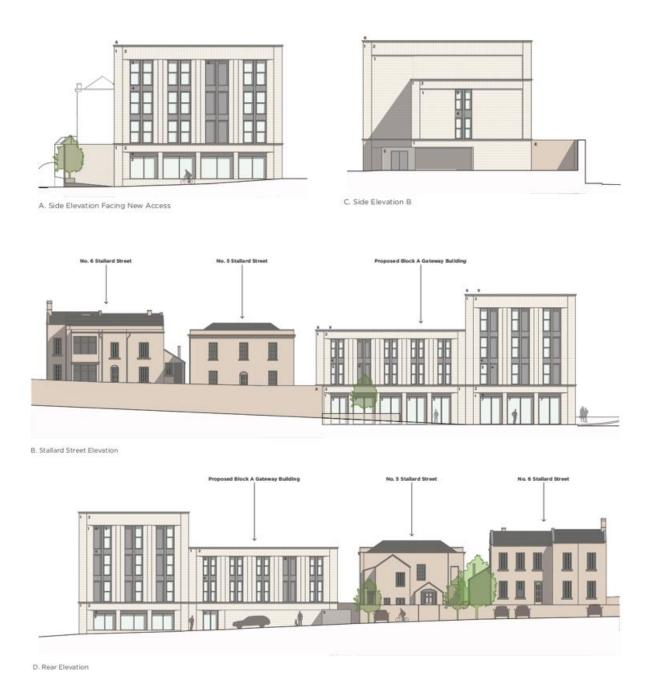


Figure 9 - Gateway Building Elevations

The Old Chapel would sit adjacent to Innox Place on the site of an historic Methodist Chapel that has subsequently been demolished. It is currently an empty part of the site with an unattractive blank gable on the end of Innox Place. The building would enclose this part of the site and provide a gateway into the 'Innox Quarter' as well as masking the unattractive blank gable wall and enabling overhead signage.

It would be contemporary in design reflective of the former industrial heritage of the site and would comprise of 2-storeys with a largely glazed exterior, the proportions of which have been informed by Innox Place (see figures 10 and 11 respectively).

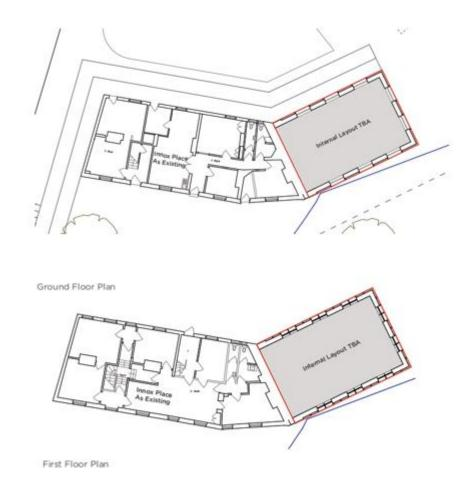


Figure 10 – The Old Chapel Floor Plans

It would be constructed out of metal cladding with grey framed windows and doors. It is proposed to have a green roof with PV panels on top.

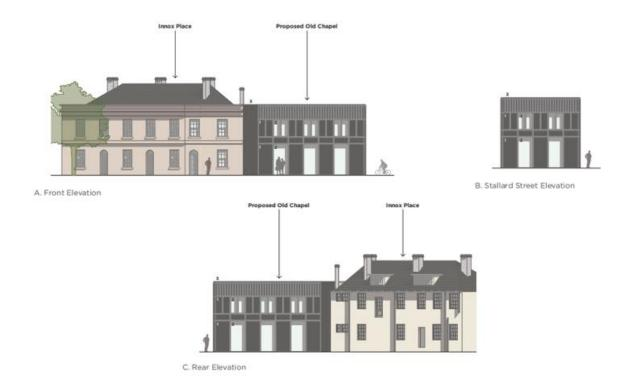


Figure 11 - The Old Chapel Elevations

The remainder of the retained buildings that form part of the full application comprise Innox Place, Innox Mills, The Brewery, Dyehouse and Cloth Mill. As noted from the development description for the full planning application, the works merely relate to the external aspects of these buildings (save for the Cloth Mill which is due to be demolished). There are no internal works proposed. Any internal works would either be the subject of further listed building consent applications where the building is listed (Innox Place and Innox Mills) or where not listed, no further action necessary (the case for The Brewery and Dyehouse).

However, the full application does involve the change of use of these buildings to an E class use save for the Dyehouse and Brewery which would form bat mitigation and a change of use to a dual use comprising internal market and Class E.

With regards to external works, Innox Place and Innox Mills would see all existing windows and doors repaired to match existing, and brickwork, stonework, rainwater goods and roofing repaired where required. Some minor demolition works are proposed to the Mill to remove small modern additions and also sections of render are to be removed to expose the brickwork.

The Dyehouse and Brewery would have the same repair treatment applied to it. The clothing factory that adjoins the Brewery is to be demolished with a new gable elevation designed in matching brickwork to cap off the end section of the building. In the northern elevation a new metal door would be inserted with grills for bat access.

The elevation and plans for these buildings can be seen on the online file. Due to this aspect of the application largely being repair work, the plans have not been included in the report as the status quo will largely remain and can be garnished from the photos below.

Below are photographs taken at various locations in and around the site during the month of September 2021. The full set can be seen on the online file under the reference, Site Visit Photos and dated 21 September 2021.





View from inside 'Innox Square' looking west. Innox Place is to the left of the photograph, Innox Mills to the rear and the Brewery and Dyehouse Façade is visible on the right.



ANNEX A - COMMITTEE REPORT 29 NOVEMBER 2023



View looking south-easterly towards Town Bridge along the River Biss Corridor from behind the former Cloth Mill (proposed to be demolished).





View from the site looking in a northerly direction towards the industrial estates on the other side of the River Biss. This area is to form part of the public open space.





View looking in a south easterly direction towards the rear of the former Cloth Mill (to be demolished), Brewery and Dyehouse. This will form public open space and parking for 'Innox Square.'





View from the rear of the site looking in a south-westerly direction. The former Mill, brewery and dyehouse buildings that will make up 'Innox Square' can be seen on the left hand side of the photograph, with the buildings on Stallard Street in the middle and the Station and spire of Holy Trinity Church (visible) to the right.





View looking in a north-westerly direction of the rear of the site that borders the River Biss which will form part of the public open space. Glimpses of the Maltings Industrial Park buildings can be seen through the trees.

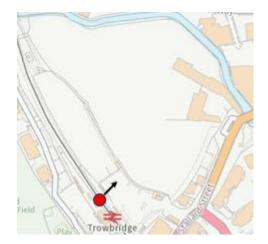




View from the car park to the rear of Trowbridge Train Station looking in a southerly direction. This area is proposed as terraced housing and is referred to as 'The Sidings' in the proposals outlined above.



ANNEX A - COMMITTEE REPORT 29 NOVEMBER 2023



View from the Station Railway Bridge looking northeasterly across the site towards the former mill buildings and Innox Place.





View from Stallard's Street in front of Beauford Mansions looking in a north-westerly direction towards the site frontage. The buildings on the left hand side are No.'s 5-9 Stallard Street (refurbished as part of a separate application). The central gap will be the location of the Gateway Building with access and 'Innox Quarter' on the far right.





A closer view of the vehicular access point into the site from the bus stop opposite on Stallard's Street. The access will be formed to the left of Innox Place which is the Georgian terrace at the front of the group of buildings. To the left of the access will be the new cornerstone building referred to as 'The Gateway Building.'



ANNEX A - COMMITTEE REPORT 29 NOVEMBER 2023



View from inside Innox Mills first floor looking west across the site towards Trowbridge Train Station. On the left hand side you can see the buildings of Stallard Street and the gap where 'The Gateway Building' is proposed. The middle to right hand side of the photograph shows the area known as Bowyers Place in the DAS which will be a range of family housing with access through to the Station.





View from inside the first floor of Innox Mill looking in a north-westerly direction towards the rear of the site. The area of the site that is predominantly shows in this photograph is what is referred to in the DAS as The Mill Quarter — high density residential with a mill like character.





View from the rooftop of The Dyehouse looking in a westerly directly over what will become 'Innox Square.' You can see the blank elevation of Innox Place and the space to the side of it that will be the location of the building referred to as 'The Old Chapel.'





Internal view of the first floor of Innox Mills. This photograph shows the general state of the interior of these buildings and how the proposed development can bring much needed repair works to the building. It also highlights how important the restoration of this and the other heritage assets on the site is to secure their long term vitality and viability.

6. Planning Policy

Wiltshire Core Strategy 2015 (WCS)

- CP1 Settlement Strategy
- CP2 Delivery Strategy
- CP3 Infrastructure Requirements
- CP28 Trowbridge Central Areas of Opportunity
- CP29 Trowbridge Community Area Strategy
- CP30 Trowbridge Low-Carbon Renewable Energy Network
- CP41 Sustainable Construction and Low Carbon Energy
- CP43 Providing Affordable Homes
- CP45 Meeting Wiltshire's Housing Needs
- CP48 Supporting Rural Life
- CP50 Biodiversity and Geodiversity
- CP51 Landscape

- CP52 Green Infrastructure
- CP55 Air Quality
- CP56 Land Contamination
- CP57 Ensuring High Quality Design and Place Shaping
- CP58 Ensuring the Conservation of the Historic Environment
- CP60 Sustainable Transport
- CP61 Transport and New Development
- CP62 Development Impacts on the Transport Network
- CP64 Demand Management
- CP67 Flood Risk

Wiltshire Waste Core Strategy

WCS6 (Waste Audit)

Saved Policies for the West Wiltshire District Local Plan (1st Alteration)

U1a Foul Water Disposal

U2 Surface Water Disposal

U4 Ground Source Protection Areas

Other

- The Wiltshire Waste Core Strategy (adopted 2009)
- Wiltshire Housing Site Allocations Plan (adopted Feb 2020)
- Revised Wiltshire Planning Obligations SPD (October 2016)
- Policy WCS6 Waste Reduction and Auditing
- Waste storage and collection: guidance for developers SPD
- The Wiltshire Local Transport Plan (LTP) and Car Parking Strategy
- West Wiltshire Leisure and Recreation DPD (2009)
- National Planning Policy Framework
- Planning Practice Guidance (PPG)
- Circular 06/2005 Biodiversity and Geological Conservation
- "The Setting of Heritage Assets: Historic Environment Good Practice Advice in Planning 3" (HE GPA3)
- Trowbridge Bat Mitigation Strategy (TBMS) SPD

Emerging Policy: Wiltshire Local Plan Review

At the current time, the Wiltshire Local Plan Review (LPR) is in the early stages of preparation and cannot be afforded material weight at this stage. On 18 July, members of the Full Council voted to progress to Regulation 19 stage for the emerging Local Plan and consultation commenced on the plan in September 2023. As drafted, the emerging Plan does however allocate Innox Mills. The draft text for this allocation in italics below and the concept plan for the site is shown at figure 12.

Land at Innox Mills

4.290 Innox Mills is a highly sustainable brownfield site in the centre of Trowbridge. Allocating the site will provide high quality homes and other facilities through regeneration and redevelopment. There will be a variety of dwelling types, including potential for apartments in converting existing heritage stock and new housing will reflect the site's context and urban

setting. The development will also provide mixed commercial, recreation and cultural uses with public realm and landscaping to blend a commercial feel and green spaces.

4.291 The delivery of homes on the site will create a new neighbourhood of the town that should include services and facilities to serve it. A small retail element could provide convenience without undermining the primary role of the town centre. Educational provision would be sought offsite and developer contributions made for this.

4.292 The site is well connected to the town centre, with walking and cycling routes adjacent to the site that can be incorporated into the design of the development to deliver vibrancy and legibility. The railway station is opposite the site and there are already regular bus services on Stallards Street. Potential light pollution from the railway station will need to be considered through the planning application process. Future residents would be able to easily access the town centre on foot or bike. The development would be seen as a consolidating extension to the heart of the town, which would help to increase footfall and boost local trade. It is also in close proximity to a range of employment opportunities within the town centre and at Canal Road Industrial Estate. The proposals support place-shaping priorities for a more vibrant town centre and sustainable travel choices.

Policy 55

Land at Innox Mills, Trowbridge

Land at Innox Mills, Trowbridge, as identified on the Policies Map, is allocated for the development of approximately 175 dwellings with a minimum of 10% affordable housing provision, and mixed commercial, recreation and cultural uses.

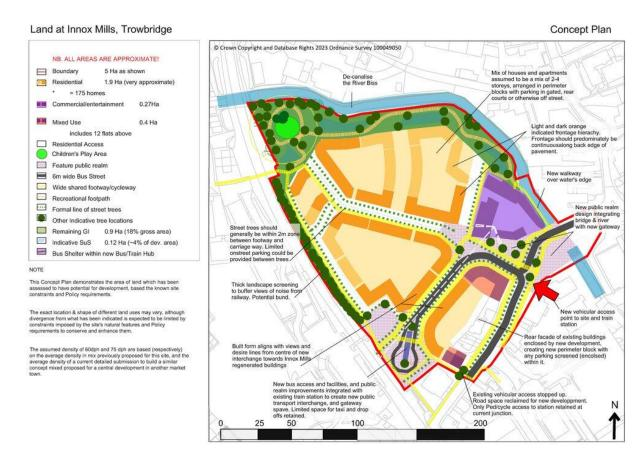
A single comprehensive masterplan, phasing and delivery strategy for the development, must be prepared and approved by the local planning authority in advance of any planning application being submitted for the whole or part of the allocated site. This must take account of the requirements of this policy and the principles shown within the concept plan and be prepared in consultation with the local community and local planning authority. Subsequent planning applications must be in accordance with the approved masterplan.

Infrastructure and mitigation requirements include:

- a new vehicular access off Stallard Street and improvements to connectivity to the railway station through a new entrance to the site which will incorporate a bus loop;
- enhancements should be made to Stallard Street to increase the standard and size of bus stops and waiting areas and pedestrian infrastructure, wherever possible this should tie in with the council's Future High Streets Fund scheme;
- improvements to cycling and walking routes through the site to link to the existing network ensuring that the linkages from the site to the town and key destination points;
- access to the railway station should also be served by a new lift access to the railway line bridge in order to facilitate disabled access to both platforms from within the station:
- core bat habitat to be protected and enhanced. Design and layout will be informed by appropriate surveys, impact assessments and the Trowbridge Bat Mitigation Strategy (TBMS) and include funding contributions towards management, monitoring and anyoff site measures as necessary, as informed by the TBMS;
- high quality design which allows for vistas into and through the site to the key features
 of the town including the architectural buildings and church. The layout of the site
 should be in accordance with easements required for the infrastructure below ground;

- sensitive design and layout, which ensures the significance of heritage assets and their settings, on and adjacent to the site, including the Trowbridge Conservation Area and it's setting, are not subject to unacceptable harm;
- securing appropriate retention, restoration and reuse of heritage assets to ensure they
 are converted to viable new uses. This shall be informed by appropriate heritage and
 archaeological assessments;
- developing the riverside with attractive river frontage with public realm improvements to incorporate bat mitigation, flood alleviation and open space provision to enhance the River Biss corridor;
- moderate off-site infrastructure reinforcement for both water supply and foul water drainage as necessary;
- design and layout to take into consideration wastewater infrastructure crossing the site;
- an odour assessment to assess the potential impacts of the odour buffer of the sewage treatment works. Results of the assessment and any mitigation measures should be adopted;
- a noise assessment to assess the potential impacts of the highway network. Results
 of the assessment and any mitigation measures should be adopted; and
- financial contributions towards early years, primary and secondary education school places.

4.293 How the site may be developed is shown on the concept plan as shown in Figure 4.40. This illustrates one treatment of the site that considers mitigation requirements and the homes, other uses and infrastructure envisaged.



ANNEX A - COMMITTEE REPORT 29 NOVEMBER 2023

Figure 12 Land at Innox Mills, Trowbridge Concept Plan

The agent has made representations on the draft allocation policy for Innox Mills. They have principally set out their objection to the numbers proposed on the allocation and have cited the detailed viability appraisal that has accompanied their application as justification for a higher quantum of development. The higher numbers proposed by the applicant are to ensure the scheme remains viable.

7. Summary of consultation responses

<u>Trowbridge Town Council</u> (initial comments) – No objection subject to the following conditions, details and informatives:

- a. The consolidation of all play equipment into the LEAP (7B) to the north of the site, leaving the area allocated as a LAP (7E) as open greenspace.
- b. That the LEAP (7B) should have a metal hoop-topped fence around it.
- c. That the main spine route through the development from the railway underbridge/NCN link to Stallard Street/Town bridge should be clearly designated as shared space for cycling as the most direct route for cyclists.
- d. That the pedestrian link (6) alongside the railway line and the riverside walk (7) should also be designed as shared use routes for pedestrians and cyclists.
- e. The inclusion of 'Henry de Bohun' as either a significant street name or building name within the development.
- f. That the development should include high quality historical interpretation which references the previous uses of buildings and other parts of the site.
- g. That the LEAP is transferred to Trowbridge Town Council once completed.
- h. Inclusion of Swift bird boxes.
- i. Relocation of bus stop on Stallard Street opposed to the proposed location which results in a reduction in on-street parking and has no suitable space for a shelter. The bus stop should remain in almost its current location, not requiring relocation of the bus shelter as per the drawing below.
- j. Retention (in a suitable location on Stallard Street Trowbridge, if it has to be moved) of the original 'Haden' iron gully which is currently located close to the bus stop which is proposed to be moved, with suitable historic interpretation provided related to the manufacture of this item.
- k. Provision of a drinking water refill point in partnership with Wessex Water on a suitable route through the development from the railway station to the town centre.

Trowbridge Town Council (final comments)

Minor changes to the masterplan have been made to accommodate some of the Highway's objections, including better provision for pedestrian access to the railway station and potential future vehicular access to the railway station. No significant material changes have been made. The committee may therefore wish to retain its existing previous comments.

Local Highways Authority - Objection

As it stands, the Highways Authority consider the proposals to present an additional traffic impact upon a highway network subject to continuing congestion thereby exacerbating

existing highway vehicle capacity and reducing the attractiveness of walking and cycling routes as a result of congestion.

In addition to the above, the Highway Authority considers that the illustrative masterplan makes no consideration of vehicular access to the Railway Station thereby preventing any realistic mitigation to traffic movements on the local highway network and fails to maximise connectivity to a major transport hub.

The proposals also make limited consideration for the necessary public realm improvements to enhance walking and cycling connectivity with the site, to reduce the severance of the site with routes to the Town Centre and to enhance public transport infrastructure.

The Highways Authority have presented a proposal which includes:

- access from the site to the Station Car Park
- closing off the existing station approach road from Stallard Street
- removing the mini roundabout opposite the entrance to the station and reconfiguring the junction
- consolidating the signal-controlled crossings to just one on Stallard Street
- public realm improvements along Stallard Street towards Wicker Hill

In order to achieve the above, planning obligations are necessary with commuted sums presented to cover the costs of works in addition to Highways Dedication works and other legal processes associated with Highways. If this scheme of mitigation is delivered, then the Highways Authority would accept that this proposal could then be delivered without having an unacceptable impact as this proposal would improve traffic flows in this part of the Town. In addition to planning obligations they have suggested a number of conditions that would be necessary in the event such proposals are presented to cover all relevant and necessary highways matters to make the development acceptable in planning terms. These would cover:

- full design details of the vehicular access into the site
- detailed designs of the access roads to the station and delivery timescales
- detailed scheme for all the pedestrian and cycle paths
- details of EV Charging points
- details for the provision of mobility hub offering sustainable travel information and facilities

However, as the applicant have not sought to propose the scheme presented by the Council due to viability concerns, the Highways Authority object to the proposal on the basis that the scheme is contrary to Core Policies 60, 61 and 62.

Lead Local Flood Authority (final comments) – no objection

For the outline planning application, no objections subject to a detailed surface water drainage strategy.

For the full planning application, no objections subject to conditions.

Environment Agency (final comments) – no objection

No objection subject to a number of conditions, primarily to ensure there are no harmful impacts to the River Biss through controls to prevent pollution, excess surface water discharge

and to ensure its continued function from an ecological point of view. They have also sought to ensure that the EA retains an access point to the river via planning condition..

Network Rail - no objection

Network Rail has no objection in principle to the revised proposals but due to the proposal being next to Network Rail land and infrastructure they want to ensure that no part of the development adversely impacts the safety, operation and integrity of the operational railway. They have included asset protection comments which the applicant is strongly recommended to action should the proposal be granted planning permission.

Any works on this land will need to be undertaken following engagement with Asset Protection to determine the interface with Network Rail assets, buried or otherwise and by entering into a Basis Asset Protection Agreement, if required, with a minimum of 3months notice before works start. Initially the outside party should contact assetprotectionwestern@networkrail.co.uk.

Any change to the access into the Station Car park will require regulatory consultation and approval to be obtained, together with potential changes to Station Documentation and legal costs associated with this. We would expect the promoter of such works to be responsible for funding the costs and working with NR and GWR to discuss and agree proposals which would have to be consulted through Station Change (Regulatory consultation process). If the access to the station is to be re-routed through the new development, a right of access will need to be granted to NR along this route until this is adopted and the legal costs for this documentation funded by the proposer of these works.

Network Rail have a right of access under a Conveyance dated 29 December 1983 made between The British Railways Board and Unigate Properties Limited which would need to be retained at all times and this would need to include Network Rail's right to take access to the gate at the far north west corner of the proposed site (as noted on the site masterplan).

The applicant should be made aware of the covenants contained in the Conveyance, particularly clause 3 concerning the requirement to obtain Network Rail's approval for any works within 3 metres of Network Rail's ownership boundary.

The applicant should be made aware of the covenants contained in the demarcation agreement dated 6th December 1995 as updated by a Deed of Rectification dated 13th November 1997, and also the covenants contained in the Conveyance dated 9th November 1967 made between The British Railways Board and Bowyers (Wiltshire) Limited.

Wiltshire Council Education - no objection subject to S106

The Council's Education Team have no objections to the development subject to securing s106 money towards the provision of early years, primary and secondary education. The money requested is set out in more detail within the report.

Wiltshire Council Economic Development - no objection

Throughout the application they have shown continued support for the scheme.

Wiltshire Council Landscape Officer - comments

They have concerns about the fact that the River Biss remains largely canalised in the proposals set out, the lack of street trees down the main street, and SUDs features being more fully incorporated into the scheme. After a meeting was held with the Landscape Officer and applicant's team, the issues have been somewhat addressed subject to further conditions/details ate REM stage. Comments are included on this in the report.

Wiltshire Council Conservation Officer - no objection and comments

The full response can be viewed on the file; however their summary is as follows:

"The redevelopment of the Bowyers site offers an opportunity to reverse the pattern of long-term erosion which has blighted this area and current government policy suggests that a successful application should fully exploit this opportunity for enhancement in order to realise and maximise both aesthetic and economic benefits. Previous approvals for the site imply that the principle of the scheme is acceptable from the point of view of the built historic environment and, overall, the current proposals are more appropriate in terms of their scale and relationship to the street of the proposed new development and of access arrangements. There is an opportunity for well-designed units within wider scheme to be far more appropriate in townscape terms than a petrol fillings station and supermarket.

On this basis the impact of the proposals on heritage assets will be largely positive and the requirements of current conservation legislation, policy or guidance are considered to be met and I have no fundamental objection to make to the approval of the current scheme although I urge that the above matters relating to the mechanisms for securing the proposed heritage benefits from the scheme be addressed.

In addition, conditions should be added to secure an appropriate level of detail required to underpin a high quality scheme:

- Full details of all new materials, including samples;
- Large scale details of architectural features including: parapets, windows, (including elevations and sections of the windows, head, sill and window reveal details), external doors, vents and extracts, rainwater goods;
- Construction of sample panels to control details of new brickwork walling, including details of feature panels and decorative treatments. The sample panels shall then be left in position for comparison whilst the development is carried out.
- Details of hard and soft landscaping
- Details of lighting and signage"

Wiltshire Council Public Open Space - no objection

The outline planning application requires 8,487.5m² of public open space (including 430.11m² equipped play space) to be provided on site. Noting the POS area is short of the requirements, they request a financial contribution to deliver off-site POS. They have identified Stallard Recreation Field.

They also require money for the improvement or development of sports pitches or associated facilities that enable their use. They have also identified Stallard Recreation Field as the target site for this.

They have no requirements for the FULL element of the application.

The space requirements and contribution requested is set out in more detail within the report.

ANNEX A - COMMITTEE REPORT 29 NOVEMBER 2023

Wiltshire Council Public Protection - no objections subject to conditions.

Wiltshire Council Ecology (final comments) - no objection subject to conditions.

Natural England – no objection

Having reviewed the Appropriate Assessment Natural England concurs with the conclusion of Wiltshire Ecology that subject to the mitigation identified being secured, an adverse effect on the integrity of the Bath and Bradford on Avon Bats SAC can be avoided.

Wiltshire Council Urban Design (final comments) - no objection

This is a key historic site within the centre of Trowbridge, it also presents many constraints to new development. The Design and Access Statement (D&AS) clearly explains how these opportunities and constraints have been addressed by the architects. As a result, the proposed scheme responds well to the site's location and historic buildings that are to be retained. They therefore have no objections to what is being proposed here. Some recommendations are set out in their response.

Wessex Water (initial comment) - Comments

The masterplan shows buildings and a SuDS feature / tree planting over the existing strategic surface and foul water sewers crossing the site. The applicant's consultants have indicated that the apparatus will be diverted to achieve the required easements (6 metres either side of the outside edge of both sewers) There is no current evidence to show that a diversion will work within the masterplan layout in terms of easements (especially close to the riverbank) and levels (to ensure flow velocities can be maintained).

We recommend a drawing be submitted showing the proposed diversion. Whether or not a diversion can be achieved will be subject to application to Wessex Water, a fee and engineering assessment. The cost of the diversion will be borne by the developer. Any damage of our apparatus by a third party will result in a claim for damages. Should this application gain approval it is recommended that a condition is applied to ensure a scheme of diversion works can be agreed prior to construction on site to ensure existing customers are protected from a loss of service and sewer flooding and there is no pollution to the River Biss.

Wessex Water (Final Comment)

The main issues:

- The strategic sewers are shown to be diverted too close to the watercourse. There will be construction and future access issues. (especially where the sewers pass between the attenuation basin and the river).
- The diversion appears to redirect all foul flows into just one sewer that crosses the railway. There are two sewers crossing the railway to ensure uninterrupted service should one sewer fail or require maintenance.
- It appears that a new on site surface water passes beneath the surface water detention basin. The surface water network has not been designed to Water Industry guidelines and in its current form will not be adopted by Wessex Water.
- There are no distances marked on the drawings the 1200mm diameter sewer crossing the site that is shown as remaining in-situ must be 6 metres away from any building. Any

changes to vertical levels will need to be agreed. A build near application will be required for this sewer.

The current layout does not appear to be able to accommodate strategic infrastructure crossing the site. This will need to be agreed to Wessex Water's satisfaction prior to determination.

Wiltshire Council Waste and Recycling - no objection subject to S106

They have no objection to the proposal subject to conditions. The on-site infrastructure required by the proposal is the provision of waste and recycling containers for each residential unit to be delivered via a s106. At REM stage they would require vehicle tracking to demonstrate manoeuvrable space for refuse lorries and the identification of collection and storage points for dwellings and flats.

SUSTRANS - comments

In summary, they require:

- 1) The proposed pedestrian and cycle link from NCN 4 spur through the development site should be compliant with the Cycle Infrastructure Design Guidance in Local
- 2) Transport Note 1/20; and the direct link proposed from the development site to Trowbridge Station should be a designated pedestrian and cycling route.

Wiltshire Council Rights of Way

Footpaths TROW72 and TROW73 run through this site and must be accommodated. The previous development on the site applied for diversions, the legal orders were undertaken but the diversions were not completed on the ground as the development did not proceed.

The developer has acknowledged the presence of the rights of way and has shown how they propose to accommodate them. Slight realignments would be required and the developer has appreciated that this will require them to apply for legal orders.

Therefore, they have no concerns about the proposals at this point in time.

8. Publicity

The application was advertised initially by way of a site notice and neighbour notification letters. An advert was also placed in the press for the application. There have been a series of amendments to the application which were advertised by way of neighbour notification letters.

20 objections letters have been submitted (a small number for a development of this scale. The material planning considerations that have come out of all of this are summarised below.

<u>Need</u>

- We do not need more housing in Trowbridge.
- Where are the leisure facilities Trowbridge so clearly need?
- The commercial (leisure/retail and offices) element of this site should be a much higher percentage of the overall built area

- The recent pandemic has changed our ways of working and socialising and I'm not sure a large amount of new office space is needed
- Many years ago Graham Payne was an advocate of using future housing developments
 to draw people using the Universities in Bath away from Bath and into Trowbridge by
 using flats for student accommodation, bringing perhaps a more educated base of people
 into the area and making full use of the bus and rail services.
- Disappointing that the early promise of improved facilities for the town have been trumped by the drift to 'quick-buck' housing development but a more activist local authority involvement is required to solve something the commercial market will not offer alone

Ecology / Environment

Need to accommodate swift boxes in the development due to their declining populations.

Design / Character of the Area

- As wonderful as a cultural hub is, the reality should be all the buildings on the site should be torn down. There is no nostalgia for buildings that have been sitting to rot for 10+ years.
- The site has fantastic potential and to skew the plans by working around these disused building is just going against the vision of the town's future.
- Trowbridge deserves better, the developer should give up their profiteering plans, the Council should step in, and we could really transform the gateway to Trowbridge so much that people would flock here.
- We should be building new public realm space to enhance the train station's gateway
 access to the town centre, as well as fixing the broken traffic problems, not allowing a
 developer to shove as many homes as possible into an unsuitable site.

<u>Infrastructure</u>

- There is not adequate infrastructure to accommodate all this extra housing e.g. health services and schools.
- Disappointing to see no plans to include anything at all to enhance everyday life in our town, when we are crying out for leisure and cultural facilities and this is a prime location in the town centre. Houses and a convenience shop aren't going to do much to benefit the townspeople in the long run.
- More houses will cripple the infrastructure of Trowbridge.

Pollution

• Concerns over emissions from all the extra cars in the town centre.

Contrary to Development Plan

• My objection is based on this part of the Wiltshire Core Strategy as adopted in 2015: Trowbridge Area Strategy, 5.148 (page 179). "Improvements associated with the need to better integrate the various modes of public transport are also needed, including the potential for a fundamental re-design of the railway station as the gateway to the town centre." This application does not seem to address this opportunity to make the railway station part of the gateway to the town centre.

Highways / Parking

 There is a lack of access and the development will lead to an already congested town centre.

- The roads are not equipped especially Stallard's street. Unless they plan on adding a
 dual carriage way and traffic light system at the already busy round about adjacent Asda
 and station.
- This application doesn't provide a clear route for traffic to the railway station via the vehicular access from Stallard Street to help alleviate existing traffic problems.
- Lacks sufficient parking provision.
- The main entrance to the proposed housing estate from Stallard Street should be a mini roundabout. This mini roundabout should also have an exit into the carpark of the Clark Mills complex. As the road is so wide there, there is plenty of space and no demolition or extra asphalt would be required; just repainting of road markings. This change would make exit from both sites safer and easier plus would slow traffic on Stallard Street making the road safer for pedestrians crossing the road and cyclists.

Heritage

 Concern with the scheme as presented due to the non-listed heritage assets (Dyehouse and Brewery) being progressed in the final phase of the scheme and the listed buildings at 5-9 Stallard Street are subject to a separate application - stranding these 'problem buildings' from the overall scheme and risking that commercial pressures/imperatives will be applied to an unsatisfactory (aka a cheap but 'only commercially viable') treatment of these buildings in the future.

Impact upon existing businesses

• Introducing to much housing into commercial area's/town centres can have a detrimental impact on Businesses due to complaints regarding noise and light pollution.

There has been under 10 letters of support for the scheme. Most of the comments relate to how this development is much welcomed given that the site has been derelict for some time now. Support is from local businesses who have commented on what the site has already done for the town in hosting markets and outdoor cinema events. It is noted that this figure is not perhaps representative of the town as there would appear to be much greater support for the redevelopment of this site including the Trowbridge Chamber of Commerce. Furthermore, a lot of the objection letters received were in favour of the redevelopment of the site just not wishing to see as much, if any, housing proposed.

9. Planning Considerations

Section 70(2) of the Town and Country Planning Act 1990 and section 38(6) of the Planning and Compulsory Purchase Act 2004 require that the determination of planning applications must be made in accordance with the Development Plan unless material considerations indicate otherwise.

9.1 Principle of Development (outline application)

Trowbridge is identified as a Principal Settlement in the WCS. Core Policy 1 identifies Principal Settlements as ones that will provide significant levels of jobs and homes. There is a presumption in favour of sustainable development within the Limits of Development (LoD) of Principal Settlements as identified by Core Policy 2.

Core Policies 28 and 29 of the WCS address the Spatial Strategy for Trowbridge and the Trowbridge Central Area. The explanatory notes with these policies state that the regeneration of Trowbridge is a priority and a number of development sites have been identified – "the development of these sites should incorporate a mix of retail, leisure, business and residential uses and be compatible with Core Policy 36 [Economic Development] ...".

The outline element of the scheme proposes 243 dwellings. As the site is within the LoD of Trowbridge, one can accept that it is an acceptable location in principle for new housing. With regards the scale of housing proposed, 243 dwellings is not considered to exceed the growth levels envisaged at Principal Settlements i.e. significant levels of growth. This element of the outline proposal can, therefore, be considered acceptable in principle.

In addition to housing, the outline element also includes the erection of a convenience store (Class E) and up to 872 sqm of new commercial floor space (also Class E). The same conclusions are drawn as above – the site is within the LoD and thus supported by Core Policy 2 and the scale of provision is compliant with Core Policy 1. This element of the outline proposal can also be considered acceptable in principle.

However, it should be noted that what constitutes sustainable development in Wiltshire is the development plan when read as a whole. The development is considered acceptable in principle, but, whether it constitutes sustainable development depends very much on how it is measured against the other relevant policies of the development plan. These will be considered in the next sections of this report.

9.2 Principle of Development (full application)

The full application includes the following:

- Erection of convenience store (333 sqm GIA)
- 12 No. apartments
- Change of use of Innox Mills to Class E
- 80 sgm GIA extension to Innox Place and change of use to Class E.
- Conversion and change of use of Dyehouse and Brewery for use as bat mitigation and change of use to a dual use internal market/Class E.

The 12 No. apartments are considered acceptable in principle for the reasons already stated above i.e., within LoD and of suitable scale (both individually and in combination with the 243 dwellings proposed in outline form). The same conclusions are drawn for the commercial uses as with the outline consent (permitted with LoD at a scale commensurate to that set out at Core Policy 1).

9.3 Need

The Council cannot currently demonstrate a 5-year housing land supply (5YRHLS). The provision of housing would count as a significant material benefit of the scheme. On the planning balance, this would weigh heavily in favour of permitting the development. In light of the lack of a 5YRHLS, there is a need for further housing in the county and, Trowbridge being a Principal Settlement (in the WCS), means it is one of the most suitable locations in which to make up the shortfall in supply. It should be noted that 'need' is determined at a county level and, therefore, any sustainable housing development within Wiltshire is capable of contributing towards the supply.

Notwithstanding the above, it is noted that a number of third parties have queried the need for further housing within Trowbridge and also whether this site is appropriate for said housing. Comments have also been made regarding the lack of infrastructure within the town and the significant need for more retail, office and leisure facilities. In response, this is a regeneration scheme, on a brownfield site, that has had various industrial uses over the previous decades. This history of the site does throw up challenges to delivering a commercially viable scheme as former industrial processes will have contaminated the land, with significant remediation costs required to address this – this is evident in that the site has remained vacant since 2008 with the last proposals presented in 2012.

Whilst it may be the preference of some third parties to see more retail and leisure facilities provided on the site, the Council must have regard to commercial viability if it is to ever see planning approvals get built out. In this regard, the developer has submitted a viability report which has been independently reviewed for the Council. From this report it is evident that the housing element of the proposal is required to make it 'stack up' financially, especially the large costs envisaged with repairing and converting the former mill buildings as well as the remediation strategy for the contaminated land issue.

Furthermore, as seen above, the scheme is not without a significant element of commercial space (over 4000m²). It is considered that the right balance has been struck between the need to ensure the site delivers facilities for the town as part of regeneration proposals and the provision of housing. It should be noted that locations close to or adjacent to town centres are very much locations where the government is keen to see housing growth as they offer the most sustainable options for accessing services, facilities, and jobs (as opposed to the much objected to, but needed, greenfield developments on the outskirts of the town). Moreover, the residential element compliments the commercial aspects of the scheme with future occupants bringing their economic expenditure to support the E Class Uses. The dwellings would also provide natural surveillance, overlooking the commercial uses, public open space and footpaths of the development, providing a safer and more welcoming environment. Although there is some objection to the housing, without it, the scheme wouldn't stack up and the town would not see the additional retail and leisure uses that are proposed in this application.

9.4 Design

In supporting the regeneration of the central area of Trowbridge, Core Policy 28 specifically requires proposals to 'meet high quality design and sustainability standards including exemplary public realm and strong pedestrian and sustainable travel linkages'. Core Policy 57 compliments this policy and looks at how development can achieve high quality design.

Page 52 of the Design and Access Statement (DAS) sets out the vision for the site. It states that:

"The site at Innox Mills provides an excellent opportunity for a comprehensive and sustainable mixed use development that will enhance the character and improve the environment and vibrancy of the immediate context and wider town of Trowbridge.

This significant and major urban regeneration site provides the opportunity to provide much needed new homes in a sustainable location. the site will act as a new focus for the area and will reconnect and establish new urban realm, environmental corridors and improved townscape in Trowbridge.

This new vision for the site will be underpinned by the introduction of new high quality housing that will promote the town centre as an attractive place for urban living. a range of homes will be provided with high quality urban spaces, active frontages at street level and individual private gardens. Car parking and servicing requirements will be carefully considered and will be balanced with the need to provide a strong sense of place for the residents and wider community of Trowbridge.

A range of tenures and architectural styles will be provided within the overall development to meet and exceed the current housing demand.

An appropriate balance of suitably designed new homes and other building uses that promote reduced energy use that fit into the historic character of the area will be provided. The new buildings will be well built with natural materials that match the historic context, scale, proportion and typology of the surrounding architecture.

The site has excellent connectivity to Bath, Bristol and the south Coast and is adjacent to the vibrant town centre. The location along with the proposed mixed use for the site and facilities will encourage more sustainable and less carbon intensive choices including train travel, cycling and walking. the vision for the site will promote healthy lifestyles for residents and the existing community and encourage the adoption of more environmentally and socially acceptable decisions including WFH (Work From Home), live/Work, reduced car ownership, car sharing, cycling and designated electric vehicle hook up points.

The overall vision of the development proposals will very much enhance the wider character of the town well beyond the application boundary.

This vision is to be met within the context of existing constraints and opportunities which include the presence of landmark listed buildings within and adjoining the site; a zone of environmental importance with potential for flooding along the river; proximity to the railway station; existing pedestrian and vehicular routes through the site but poor linkages to the wider area due to the river and railway; the site's strategic position between the station, town bridge and town centre; proximity of road junctions with Bythesea Rd, Wicker Hill and Station; public sewers across the site; site topography and changes in level and the site's historic context.

This has culminated in a scheme as described in section 5 above. Whilst the majority of the site is in outline form, and therefore the detailed considerations in respect of design cannot be considered under the outline application (i.e., the layout, scale, appearance and landscaping of the development are points to be determined as part of a Reserved Matters application) the application has been accompanied by a significant volume of supporting information. This information has been provided to demonstrate how the scheme could work in design terms and to also demonstrate that the proposal would not have an adverse impact on the character and appearance of the area.

The indicative masterplan (see figure 5 above) shows one possible way in which the site could be laid out in a manner that would not have adverse impacts. The plan is detailed and is considered to be a realistic fit bearing in mind the constraints of the site identified above. The masterplan is accompanied by a series of parameter plans (see figures 6 and 7) which identify the development constraints of the site/policy requirements that necessitate land take so they can be safeguarded at REM stage. These plans act as 'fixers' as to how the layout of the development will be delivered at reserved matters stage e.g., detailing ecological buffers zones and statutory easements. These plans should be viewed alongside this section as they form the basis on which the proposals have been deemed to be acceptable form a design point of view.

Whilst the draft allocation policy in the Local Plan Review (LPR) looks to allocate 175 dwellings, the LPA is required by NPPF policy to make the most efficient use of land. If a higher quantum of units can be accommodated on the site without giving rise to material planning harm then there would be no sound basis in which to refuse permission. This application has done a more detailed analysis of the site and its constraints and considered just that, that a higher quantum can be accommodated (a high quantum is also relied upon for viability issues too, which have unlikely been tested for an allocation). Given the sites location adjacent to the town centre and railway station, this is an ideal place for having a higher density of development and is supported by NPPF para 124 where it states that "planning policies and decisions should support development that makes efficient use of land..." and at para 125 where it states that plans should seek significant uplift in average density in areas well served by public transport.

The scheme relies on predominately terraced housing and blocks of flats to deliver the quantum of dwellings proposed in this scheme. Terraced housing is characteristic of the surrounding area, notably, Bradford, Innox and Newtown Road which are examples of residential roads lying close to the development.

Naturally the presence of flats within a development proposal will push up the density of development and more critically, usually require greater building heights. The indicative plans show these flat blocks as being 4 storeys in height save for one 5 storey building. Noting the presence of 4 and 5 storey buildings within the vicinity of the site, this is not considered to be an issue were such heights to come forward at reserved matters stage i.e., it is compatible development. Furthermore, flats are common forms of development in town centre locations.

The indicative masterplan demonstrates how the housing through the development can be adapted to suit the different character areas that are identified in the DAS and as summarised in Section 5 above. The variance through the site being key to the successful delivery of this site in design terms, creating a well-considered place with locally grounded context.

Active frontages are shown at ground floor level throughout the development on certain blocks to provide a range and mix of uses amongst the residential element and satisfactorily shows how the 872m² of commercial space can be accommodated within the outline proposals in a suitable manner. This arrangement also allows for natural surveillance of the public realms and commercial spaces below which is fundamental to achieving well designed places and meets the requirements of point viii. of Core Policy 57.

The indicative masterplan demonstrates that each house would be provided with a small private amenity space to its rear which is considered sufficient for an adjacent to town centre location. The location being key to the acceptance of perhaps lesser standards here but, noting also that Wiltshire Council does not have minimum garden space standards for dwellings. Car parking provision is accommodated for each of the dwellings to a satisfactory level with individual spaces for the houses and parking courts for the flats. Sufficient visitor spaces are accounted for along with parking for Innox Square and the other commercial elements of the proposal. The parking is designed in a manner so as to reduce the presence of on street vehicles and takes account of the town centre location when looking at overall provision – a reduction in standards being permissible in areas well served by public transport.

Public open space, play space, ecological and landscape buffers, statutory easements for Wessex Water infrastructure that crosses the site as well as maintaining public rights of way and existing connection points is demonstrated on the indicative material. Sufficient space is

left for road infrastructure including safeguarding a route to the Station Car Park through the site for any future plans to shut off the current Station Approach.

In light of the above, the illustrative material accompanying the outline proposals is sufficient to demonstrate that the scale of development proposed can be delivered on the site without the appearance of overdevelopment and whilst ensuring key policies elements relevant to the delivery of this scheme are adhered too.

Whilst the DAS provides largely indicative material in relation to the outline proposals, it contains some important principles regarding the different character areas of the site, the phasing of the development and plans and sketches showing how each area may look within the development. As set out earlier, it would be prudent to ensure that the development is carried out in general accordance with the DAS so that these principles can form the foundations blocks for the detailed design presented at reserved matters stage.

Access and movement through the site are covered in more detail in the highways section of this report in including any necessary conditions. That said, from a design perspective, officers are satisfied that the outline proposals demonstrate sufficient space has been left to deliver the necessary pedestrian and cycle connectivity through the site and along the obvious routes/desire lines. Conditions suggested by the Highways Officer would cover the detailed design of these to ensure they are accessible from all abilities. In addition, a scheme of wayfinding is required to signpost people to different parts of the site and the wider town beyond. This can be conditioned and aid in the legibility of the site as well as ensuring a site wide signage scheme is devised in the interests of creating a high quality and attractive public realm (meeting CP 57 requirements again).

A scheme of public art is required and would be secured via planning condition. This can include a range of different elements such as, stand alone art installations or bespoke street furniture and hard landscaping. The DAS touches upon the use of different surfacing material laid in a weaving pattern to reflect the former Mill uses on the site. It is features such as this that, when applied throughout the site, can constitute a scheme of public art and often prove to be more effective in reflecting the history of the site/area than standalone art installations. This condition is necessary to in line with Core Policy 57 to ensure an attractive and high quality public realm that gives a sense of place.

Conditions are also necessary to cover the finer details of the design elements of the outline development proposals. Samples of materials, and submission of architectural details would be required before the construction of any of the buildings. This is to ensure the scheme delivers a high quality and attractive built environment and to prevent the standard of the development being watered down post permission in line with paragraph 135 of the NPPF. This is fairly common with larger schemes where specific materials may not be known until the site is ready to be build out.

The proposals relating to Innox Mills, Innox Place, The Dyehouse, The Brewery, The Old Chapel and The Gateway Building are proposed in full not outline form. As such, these elements of the application can, in so far as what is being applied for be assessed in detail in relation to their design and impact upon the character and appearance of the area.

Innox Mills, Innox Place, The Dyehouse and The Brewery, are to be converted into E Class uses. At this stage, it is only the external works and change of use of the buildings that is the subject of the full application. The principle of the change of use has already been covered. Turning to the external works, as outlined in Section 5 these relate to repair works only. These are prominent buildings all of heritage value (both listed and non-designated heritage assets)

which, once restored/repaired, would be able to positively contribute to the character and appearance of the area. There are no concerns from a design perspective with the restoration of these buildings. In any event, most of the works are repair works which would not need planning permission. Works that materially alter the character of the building would require planning consent but, regardless of whether consent is required or not, what is set out is acceptable.

The detailed plans do not show any internal works or subdivision of these buildings into different units and so there is nothing further to consider. However, in principle, it is accepted that E Class Uses can come forward in each of these buildings without giving rise to design concerns. The works outlined in the full application in respect of these buildings accords with Core Policy 57 of the WCS.

As and when further works are proposed, additional consent may be required for advertisements, flues, ducting etc. and listed building consent would be required for any works to the listed buildings. Consideration would be given to the character and appearance of the area at that time as well as the character and setting of the heritage assets. However, as set out above, such works are not envisaged to cause any issues that would prevent the building being fitted out for the various E Class Uses that may come forward.

The Old Chapel and The Gateway Building are both new builds to which details plans have been submitted. The plans of these buildings shown in Section 5 above can be seen in a larger format in Sections 8 and 9 of the DAS.

The Old Chapel is contemporary in design with a modern palette of materials as detailed in Section 5. Its proportions and scale are reflective of Innox Place to which it will adjoin; in doing so it will mask the blank unattractive gable elevation that is currently in situ. Its scale is respectful of the adjoining building and will, subject to conditions to control materials and detailing, be an interesting component within the streetscene. Its position assists in repairing the frontage of the site and restoring the sense of enclosure that once existed when the chapel was still there. The floor plans do not show any internal works and so this is, the same as the existing buildings - i.e. yet to be confirmed. However, as with the existing buildings, it is accepted in principle that E Class Uses can come forward in this building without giving rise to design concerns. With the conditions in place to secure architectural details and materials, the building accords with the requirements of Core Policy 57.

The Gateway Building is informed by the scale, height and proportions of No.'s 5-9 Stallard's Street but also draws context from the Mill buildings. Its position, height and size ensure that it will have significant presence on the streetscene and help provide further enclosure, order/rhythm to Stallard Street which is welcomed (the previous Morrisons scheme was lacking in this regard as the building proposed was smaller in scale and size). Whilst a large building totalling 4-storeys, it is respectful of the surrounding development noting the presence of 4-storey development already on Stallard's Street and it would not dominate or overpower the adjoining dwellings (these being set on higher ground). The overall style of the building is contemporary and so too are the materials. However, this is acceptable given its scale, proportions and fenestration are respectful of the surrounding development. Furthermore, as it is serving as a key nodal/cornerstone building at the entrance to the whole development it does need to stand out somewhat.

As with the Old Chapel, the success of the building will lie very much in the architectural detailing and the materials employed. To this end, conditions would be required as per the Old Chapel to control these details to ensure the finer elements of the design are controlled in the interest of high-quality design.

The E Class Space at ground floor is left as a blank space to come forward at a later date which is the same as the existing buildings and the Old Chapel. Again, it is accepted in principle that an E Class Use can come forward in this building without giving rise to design concerns. Any further external changes top this building are likely to require consent e.g., advertisements where the amenities of the area would be considered.

The residential element of the building occupying the first, second and third floors does not pose any design concerns. There is residential use above ground floor commercial spaces on Stallard's Street and the building would be compatible with the character of the area.

The wall that runs along the front of No.'s 5-9 Stallard Street would be continued for a short section before dropping down to provide an active frontage with the street and for level access into the Gateway Building. The introduction of the retail frontage is welcomed and would add to the character of the area offering a more open and active street. This, coupled with the pavement widening proposed as part of the s278 works would help to improve the public realm in this section of the town.

With the conditions outlined above in place, the Gateway Building would accord with the requirements of Core Policy 57 in that it would provide a high quality and attractive building that would add interest and enclosure to the current streetscene whilst respective its surroundings.

Turning away from the buildings, the parameter plan shows a number of key spaces that would be introduced as part of this regeneration scheme which would see new public realm created. Notably, space to the front of Innox Place, the external area within 'Innox Square', the space to the west of Block B (as identified on the masterplan) and the considerable amount of public open space alongside the River Biss.

Naturally, some of these spaces are meeting policy requirements (e.g., Core Policy 52 – Green Infrastructure requires the provision of accessible open spaces in accordance with the requirements of the adopted Wiltshire Open Space Standards), however, all the spaces are considered to be enhancements to the public realm of the town. They offer a variety of ways in which people can interact with and navigate through the built form and provide vibrancy and vitality to the commercial areas of the development. Subject to the conditions outlined above regarding a scheme of public art and wayfinding, along with highways conditions to ensure surfacing and routes within these spaces are accessible for all abilities, they would contribute towards the achievement of well-designed places – notably, meeting points ix. and xii. Of Core Policy 57.

With regards design consultation, the Uban Design Team have been involved in the scheme since its submission. The scheme has seen some additional information submitted and changes made to the scheme during the determination period to take account of points raised. The latest response from the UDO states that:

"The Design and Access Statement (D&AS) clearly explains how these opportunities and constraints have been addressed by the architects. As a result, the proposed scheme responds well to the site's location and historic buildings that are to be retained. I therefore have no objections to what is being proposed here."

In light of the above observations, and the final comments received from the UDO, officers consider that the design of the scheme, in so far as what is presented as part of the outline and full proposals, meets with the requirement of Core Policy 57 of the WCS.

9.5 Neighbour Amenity

With regard to the outline proposal, the precise details needed to fully assess this will come at the reserved matters stage. However, the indicative layout and building heights plan satisfactorily demonstrates that adequate levels of amenity can be achieved throughout the development for future occupants.

The application was accompanied by an Environmental Noise Assessment which has highlighted potential noise issues at the boundaries of the site, notably, Stallard Street and the railway line. It has also noted the potential for noise issues between the commercial activities on the site and the residential uses. The Environment Agency have also outlined in their response potential noise issues arising from waste activities to the north of the site.

Mitigation in the noise assessment suggests the façades facing such noise sources will need to be upgraded by using selective glazing and ventilation elements to achieve the accepted noise levels internally. This is not considered an issue in principle that would prevent the outline proposals from coming forward. Mitigation is achievable and this would need to be subject to condition as suggested by the Environmental Health Officer (EHO). With such conditions in place, it is considered that the proposals can proceed without noise and disturbance having an adverse impact upon the reasonable living conditions of the future occupants of the development site.

Sufficient spacing has been shown on the illustrative masterplan to demonstrate the outline proposals can be delivered without giving rise to undue loss of light, privacy or overshadowing to future occupants of the development site. The finer details of this would be secured and controlled at detailed design stage; the REM application would not be permitted were issues to arise e.g. inappropriate window placement.

There are no adjoining properties that stand to be adversely affected by the proposals. The nearest residential properties are located along Stallard Street where the noise from pedestrian and vehicular traffic as well as commercial activities is already present such that the scheme would not have a material impact. Properties on Innox Close/Road are separated from the development by the railway line and, the outline proposals for this part of the site largely consist of residential properties and public open space which is compatible. In principle, no issues of concern are raised here. The EHO does not raise any concerns in that regard either i.e., in principle, subject to their suggested conditions there would be no adverse impacts from the proposal on adjoining residents.

The River Biss separates the site from the properties to the north which are, in any event, business and industrial uses which would not be impacted upon in principle by a mixed used commercial and residential scheme by reason of noise and disturbance.

Given the site is separated from existing development by the railway line, Stallard Street, the River Biss and playing fields, with public open space and ecological buffers also proposed round over half of the permitter of the site, it is not considered that an the outline proposals would give rise to any loss of light, privacy or overbearing impacts to adjoining buildings/occupants.

Noting that this element of the scheme is proposed in outline form, with layout, landscaping, appearance and scale left to reserved matters, subject to the conditions referred to above, the outline elements of the proposal accord with the requirement set out in point vii of Core Policy 57.

The Old Chapel is positioned in a manner that would not cause adverse loss of light to nearby buildings nor would it result in significant overshadowing. Whilst large format glazing is proposed at second floor it is serving commercial spaces and, due to the distance and outlook would not affect the privacy of any of the nearby properties.

The use of the Old Chapel is proposed as an E Class Use (commercial) which would be compatible with the existing uses in the area and those proposed as part of the development. The same would apply for the E Class Uses proposed in Innox Mill, Innox Place, The Dyehouse and Brewery – all acceptable uses for town centre locations. In principle, one can assume no adverse impacts in this regard.

However, the E Class Use Class contains a wide variety of uses with some having the potential for greater impacts than others e.g., bars and restaurants. Although this element of the application is proposed in full, the actual breakdown of the buildings into units and the exact uses has not been proposed at this stage. Notwithstanding this, the potential impacts of noise, disturbance, smell and odour are matters that still need to address as part of this application. In that regard, it is considered that the use of planning conditions would be sufficient to address these issues. It is recommended that conditions cover the following:

- a) details of all new extraction equipment, flues vents etc. that are required to facilities any of the uses proposed in the interests of pollution control (noise and smells).
- b) details of the hours of operation of the units in the interests of noise and disturbance.

With regards to condition a), these details would need to be submitted to the LPA and agreed prior to any such equipment being installed and for b), prior to the occupation of the first unit. With such conditions in place, it can be concluded that the use of these buildings would not have an adverse impact upon the amenities of the area/nearby properties by reason of noise, smell or disturbance. Details of ventilation and extraction equipment would be required in the interest of preserving the character and setting of the heritage assets on the site therefore, the condition noted above would be addressing more than environmental issues. The EHO is content that with such conditions these uses would not have an adverse impact on the amenities of nearby residents.

The Gateway Building contains an E Class Use at ground floor level with flats above. The same conclusions can be drawn for this E Class Use as has been applied to the other buildings that are proposed in the full application. Furthermore, the same conditions would be necessary to ensure it has the same acceptable impact.

The flats above the ground floor use would look out onto Stallard's Street and the development site itself. Despite being 4-storeys, the distance and outlook from these windows is such that they would not result in significant loss of privacy to existing properties. Regarding the impacts on the outline proposal, careful consideration would need to be given to the arrangement of properties to the rear of this building at reserved matters stage to ensure future occupants are not adversely impacted. That said, a certain amount of 'buyer beware' comes into play when prospective purchasers are looking at the plans/properties on the site.

Residential use above ground floor E Class Uses is common within town centres and would therefore be a compatible use with the wider area. It would also help to provide more natural surveillance onto Stallard's Street giving it a safer feel when travelling along it in the evenings/night. Conditions a and b referred to above would, protect the flats above from any unreasonable impacts from the E Class Use proposed at ground floor level.

9.6 Heritage Impacts

From the point of view of the historic environment the main statutory tests are set out within the Planning (Listed Building and Conservation Areas) Act 1990. Section 66 requires that special regard be given to the desirability of preserving listed buildings, their settings or any features of special architectural or historic interest which they possess.

Part of the site lies within the central Trowbridge Conservation Area and Section 72(1) of the Planning (Listed Building and Conservation Areas) Act 1990 also requires the Council to pay special attention to the desirability of preserving or enhancing the character or appearance of designated Conservation Areas.

The NPPF outlines government policy for planning. It sets out three overarching objectives for the planning system in the interests of achieving sustainable development – an economic objective of building a strong economy; a social objective of fostering well-designed, beautiful and safe places and an environmental objective of protecting and enhancing our natural, built and historic environment. Chapter 16 of the NPPF 'Conserving and enhancing the historic environment' sets out policies concerning heritage and sustainable development and requires a balanced approach (paras 201-3) to decision making with harm weighed against the public benefits resulting from proposals. Paragraph 197 requires local planning authorities should take account of the desirability of sustaining and enhancing the significance of heritage assets and of new development making a positive contribution to local character and distinctiveness.

National Planning Practice Guidance provides guidance on interpreting the NPPF.

The Council's Core Strategy 'Core Policy 58: Ensuring the conservation of the historic environment' requires that designated heritage assets and their settings will be conserved and where possible enhanced. It is also required that distinctive elements of Wiltshire's historic environment, including non-designated heritage assets, which contribute to a sense of local character and identity will be conserved, and where possible enhanced.

The Council's Core Strategy CP 57: Ensuring high quality design requires a high quality of design in all new developments. Proposals are required to demonstrate how the proposal will make a positive contribution to the character of Wiltshire and enhance local distinctiveness by responding positively to the natural and historic environment and the existing pattern of development and to the existing townscape and landscape features in terms of building layouts, built form, height, mass, scale, building line, plot size, elevational design, materials, streetscape and rooflines to effectively integrate development into its setting.

Additional guidance is provided within the Trowbridge Town Centre Conservation Assessment (2006), The River Biss Public Realm Design Guide, Urban Design Framework for Trowbridge and Transforming Trowbridge Vision Report.

The heritage assets considered in this assessment are the following:

- Innox Mils (Grade II)
- Innox Place (Grade II)
- The Dyehouse (non-designated heritage asset)
- The Brewery (non-designated heritage asset)
- The Cloth Factory (non-designated heritage asset)
- No.'s 5-8 Stallard Street (Grade II)
- No. 9 Stallard Street (non-designated heritage asset)

In addition to the listed and unlisted heritage assets within the site, there are a number of fine buildings/structures (largely listed) in the immediate vicinity, the setting of which will be affected by the proposals. These include the Town Bridge and Lock Up and the group on the eastern side of Stallard Street (including the grade II* listed No. 58).

The Conservation Officer (CO) notes in her response the requirement under paragraph 194 of the NPPF which expects applicants to describe the significance of any heritage assets affected, including any contribution made by their setting. The CO acknowledges this requirement has been met through the applicants "Heritage Statement" and "Design and Access Statement" which provide sufficient information to understand the impact of the proposals and are proportionate to their scope.

In summary the CO in her response sets out clearly what the significance of the heritage assets on the site are. They state:

"In this case the significance of the remaining historic buildings lies with their historic fabric and construction and the evidence they provide for their development and industrial uses. The site also has significance in its history and the contribution that the industry that the site housed made to the economic development of the town. The key buildings are attractive and well-built examples of their type which are valued within the town and which contribute to the character and appearance of the conservation area and setting of the nearby listed buildings."

The principle of restoring the buildings (Innox Mills, Innox Place, The Dyehouse and Brewery) and converting them to commercial uses is welcomed by the CO and was something that had been agreed in an earlier consent for the Morrisons supermarket proposals (W/12/02299/FUL). Whilst it is accepted that this largely relies upon detail that is not provided with this application, it is not felt that the works to the buildings to make them available for E Class Use will adversely harm the heritage assets. The ability through conditions (e.g., materials and architectural detailing) and the controls one can apply under any necessary future LBC, advertisement or planning applications is sufficient to ensure the finer details are acceptable from a heritage perspective. With that in mind, the proposed Innox Square is stated by the CO as having "the potential to become an attractive and well used public space."

The site access vs. the previously approved scheme is considered to be a vast improvement with a more understated access that allows for more street enclosure and public realm in front of the buildings. The previous consent proposed a roundabout (see figure 2) with a dual carriageway into the site. The current access proposals are much more understated and will have a better relationship with the heritage assets on the site and allow for enhanced public realm improvements to Stallard Street. Therefore, the element of the scheme is considered to be an improvement and would not cause any adverse harm to the settings of any of the heritage assets on or near to the site.

There are no objections from the CO to the new Gateway Building stating that it "will have a greater townscape presence and contribution to enclosure of the street." Due to its size and positioning close to the street, it will help to screen the outline proposals. As with the converted buildings, the finer details will need conditioning. Subject to these conditions, it will not adversely affect the setting of heritage assets including the character and appearance of Trowbridge Conservation Area to which it will just lie in. Furthermore, it is considered to be an improvement upon the previously consented building (see figure 2) for this location which was smaller and with greater set back from the street, not offering the same contribution and/or enhancement.

The Old Chapel would mask a current unattractive and blank gable elevation on Innox Place. It would reintroduce the sense of enclosure in this part of the site and its scale and proportions are respectful of the adjoining and nearby heritage assets. It would appear a more respectful building than the previously consented modification and extension to Innox Place under W/12/02299/FUL. With the detailing controlled via planning conditions it would not adversely affect the setting of heritage assets including the character and appearance of Trowbridge Conservation Area which it would partially be in.

There are no objections to the principle of the outline elements of the proposal. The CO notes that subject to the details, "the mix of uses and scale of development offers the opportunity to create a well-connected and designed place that enhances this area of the town" Furthermore, they note the outline proposals to the rear of No.'s 5-9 Stallard Street have the "potential for a much-improved relationship with the heritage assets." The previously approved scheme saw some landscaping and a petrol station located behind these buildings which was not ideal from a heritage perspective.

In light of the above the CO concludes that:

"On this basis the impact of the proposals on heritage assets will be largely positive and the requirements of current conservation legislation, policy or guidance are considered to be met and I have no fundamental objection to make to the approval of the current scheme..."

Noting the previous scheme consisted primarily of a large format supermarket, car park and petrol station, it is fair to say that the current scheme offers the ability to present a better relationship with the heritage assets on and off the site. Whilst the comments above are broadly positive, the conclusions are based upon a number of details that still need to be secured via condition. These are:

- Full details of all new materials, including samples;
- Large scale details of architectural features including: parapets, windows, (including elevations and sections of the windows, head, sill and window reveal details), external doors, vents and extracts, rainwater goods;
- Construction of sample panels to control details of new brickwork walling, including
 details of feature panels and decorative treatments. The sample panels shall then be left
 in position for comparison whilst the development is carried out.
- Details of hard and soft landscaping
- Details of lighting and signage

The conditions above are reasonable and necessary to ensure the development comes forward in an acceptable manner with regard to, amongst other issues, heritage matters. Such conditions are considered necessary not just from the point of view of the heritage assets but also from the perspective of achieving high quality design. Therefore, the conditions are necessary on the planning permission as well to ensure it covers the wider outline proposals and the non-designated heritage assets. As such, these do not need to appear on the LBC application – that would be duplication.

Furthermore, another key component of the CO's acceptance of the scheme is ensuring that the heritage benefits (the restoration and conversion of the existing buildings) of the scheme are brought forward i.e., to ensure that not just the outline permission comes forward and the money from that spent elsewhere without the full element being implemented.

It is therefore necessary to secure a mechanism for their delivery to ensure that the outline proposals don't just come forward without the Innox Square development taking place. This **ANNEX A - COMMITTEE REPORT 29 NOVEMBER 2023**

can be secured via a condition which has been agreed with the applicant. The applicant has agreed to the following in table 2 below.

	When will the buildings be made wind and watertight?	When will the buildings be ready for use?
Innox Mill	Prior to commencement of development	Prior to occupation of the 200 th dwelling
Innox Place	Prior to commencement of development	Prior to occupation of the 50 th dwelling
Dye House	Prior to commencement of development	Prior to occupation of the 150 th dwelling
Brewery	Prior to commencement of development (including the provision of bat roost)	Prior to occupation of the 100 th dwelling

Table 2 – Delivery of 'Innox Square' Development

With the above condition in place, the outline proposals would not be able to be commenced until the heritage assets are made wind and watertight to prevent any further decay. This would include providing adequate protection of them from any construction works occurring under the outline permission. Furthermore, the condition ensures the outline proposals cannot be completed without, at various stages throughout the build, the heritage assets on the site being made ready for occupation by an E Class Use. Whilst it may be desirable for these to come forward sooner, they are set out in this manner to ensure sufficient money is available from the sale of the outline phases to invest back into the heritage assets.

With the above conditions in place, the CO is accepting of the scheme. Whilst a scheme of this size and nature will not be devoid of any harm, the limited concerns raised by the CO above need to be weighed against the substantial public benefits that arise from the redevelopment and regeneration of this site. Notably, that the long-term vitality and viability of the heritage assets on the site is secured and that a derelict site is redeveloped with a mix of uses providing an enhancement to the character and appearance of the wider area. The provision of much needed housing and the wider public realm improvements would also be of considerable public benefit.

In light of the above, it can be concluded that there is no material conflict with CP 58 of the WCS and that the provisions under the statutory act to preserve and enhance the character and setting of listed buildings and the character and appearance of the conservation area is met. Any limited harm arising is far outweighed by the public benefits.

9.7 Landscape, Open Space and Visual Impact

The site is currently an eyesore with ruderal vegetation taking over parts of the derelict concrete hardstandings that exists across most of the area. It is fair to say, therefore, that there exists the potential to provide much visual enhancement to this area of the town.

Core Policy 51 requires development to protect, conserve and where possible enhance landscape character. The proposed hard and soft landscaping strategy demonstrates that the outline proposals will lead to enhancements to the character of this part of the town. The landscape strategy for the site will look to deliver these enhancements by implementing the following:

- To create a green corridor along the River Biss which will include footpaths, open space, formal recreation space and planting;
- To create opportunities to increase biodiversity across the site;
- To celebrate the sites industrial heritage through the hard and soft landscaping proposals;
- To provide further areas in and around the site for play and recreation;
- To provide structured planting throughout the development;
- To enhance planting along the railway line; and,
- To provide garden corridors running north-south linking new Green Infrastructure (GI) with the River Biss corridor.

In order to deliver the aims of the strategy it is necessary to ensure that space is reserved on the site for the delivery of GI. To this end the application includes a land use parameters plan (see figure 7 above) which fixes GI within the site and provides space for play areas etc, to ensure the broader aims of the landscape strategy can be delivered at reserved matters stage. Conditions will be necessary to secure this parameters plan as an approved plan and to ensure that development is carried out in general accordance with the landscape strategy (same as imposed for the DAS).

The Landscape Officer (LO) had some misgivings over the strategy, namely the interaction with the River Biss and the lack of trees down the central street. These areas are affected by other issues.

In respect of the central street this is designed around a Wessex Water easement zone above their infrastructure. It is not possible to build above this but, it may be possible to accommodate trees within the easement. Accordingly, there is no reason why at reserved matters stage planting could not come forward in this area as part of the reserved matter 'landscaping.' An informative can be imposed to ensure this matter is looked into with a view to delivering trees within the easement. Should there be barriers to the delivery of such landscaping that was accepted by the LPA then the matter would be dropped.

With regards the River Biss, the EA have concerns about the de-canalising of the river channel which effects the ability to provide the softer edges and interaction that the LO is after. However, the greater section of the River Biss is contained within the outline part of the proposals where the detailed matters relating to this aspect are yet to be approved. This matter could be further investigated at reserved matters stage and the EA have suggested a condition requiring a detailed management plan for the enhancement of the River Biss and its corridor. This would help shape the proposals at REM stage with a view to alleviating part of the LO's concerns. The LO is, therefore, in broad agreement that the scheme could progress on this basis. With that in mind, the outline aspect of this scheme would not conflict with CP51 subject to the conditions outlined above being secured.

The full element relates to the existing buildings on the site along with the two new buildings, The Old Chapel and The Gateway Building. As with the outline proposals, the regeneration of this part of the site will have a positive impact on the townscape. Subject to the aforementioned conditions, the full proposals fit in from a heritage perspective and satisfy the requirements of design policy. In light of this, it is not considered that there are specific landscape considerations that need addressing here. The full elements would be subject to a hard and soft landscaping condition which would provide a satisfactory landscaped setting for the proposals.

9.9 Flood Risk and Drainage

The application is accompanied by a site-specific Flood Risk Assessment (FRA) and drainage strategy (see figure 10). The drainage and flood mitigation strategy has been informed by topographical surveys, flood modelling, percolation testing and pre-application liaison with the Environment Agency and Wessex Water.

The strategy to deal with surface water relies on two outfalls into the River Biss. The outfalls are required to achieve betterment against the existing drainage flows rates from the site and allow for climate change.

In order to achieve this the drainage strategy relies upon a combination of SUDs features throughput the development. This includes, permeable paving, blue and green roofs, swales, rain gardens, underground cellular storage as well as traditional drainage infrastructure such as attenuation ponds. All of these methods are designed to capture at source to slow the rate of flow into the River Biss and enable control over discharge rates.

The Lead Local Flood Authority (LLFA), having reviewed all the relevant information, including the additional documentation sought by them and the EA during the application, and have removed their initial holding objection to both the full and outline schemes.

In respect of the outline application, the LLFA have no objections subject to the submission of a detailed drainage strategy as part of a planning condition to accompany the proposals submitted at reserved matters stage. This condition is considered reasonable and necessary to ensure that the outline proposals do not lead to increased risks of flooding elsewhere.

The full application relies upon the same strategy as the outline application. It is the intention to use the outfalls into the River Biss that are located within the part of the site covered by the outline proposals. As such, it will be necessary to impose the same condition to the full application i.e. that no development commences under a surface water drainage strategy is submitted to and approved in writing by the LPA.

With this condition in place, your officer's assert that the scheme now complies with current policy (Core Policy 67 of the WCS and paragraph 167 of the NPPF).

The EA have also reviewed the submitted FRA and do not raise any objections to it subject to conditions to cover the following:

- Submission of plans and cross-sections, to demonstrate that finished floor levels across the site are set to at least 300mm above the 100yr 35% climate change flood level.
- No development or ground raising shall take place on the existing land within flood zone 3 (35%cc outline) as per the submitted model outputs. If ground raising or re-profiling is necessary, no development approved by this permission shall be commenced until an updated flood risk model and detailed plans are submitted.

These conditions are considered necessary to reduce the risk of flooding to people and property and to ensure flood risk is not increased. These conditions would be in addition to those requested by the LLFA.

The Environment Agency also has a statutory duty to maintain the channel of the River Biss in this location. Such maintenance involves clearing vegetation and debris from the channel in order to minimise flood risk from blockages. Currently their operatives have no safe access points to the river. Therefore, they request that the developer includes a proper access point alongside the channel at a position of their choosing. This would include a ramp into the

channel and vehicular access. This request can be sought via a planning condition to which officers consider is reasonable and necessary.

Wessex Water have infrastructure that crosses the site (see figure 11). This plan shows 2 foul sewers and a surface water sewer running across the site in a north westerly direction. Such infrastructure cannot be built over and contains easements of 6m either side of the apparatus. Wessex Water have stated that the masterplan shows buildings and a SuDS feature / tree planting over the existing strategic surface and foul water sewers crossing the site.

With regards to the planting of street trees along the central spine road which is considered by Wessex Water to impact the most southerly of these foul sewers, this has been addressed in revisions to the parameters plans which shows the removal of these trees. Whilst this has raised concerns from the LO, as stated previously, this can be explored during the submission of the detailed landscaping schemes as part of a discharge of condition process to see if any planting can be accommodated within the statutory easements.

Turning to the other foul and surface water sewer that run to the north of the one referred in the above paragraph, it is proposed by the applicants to divert these. The applicants have provided a revised drainage strategy to cover the site (see figure 10). The proposed drainage strategy shows the diversions route with a dotted red line. The applications would need agreement with Wessex Water to divert but, the proposals below show a possible diversion route.

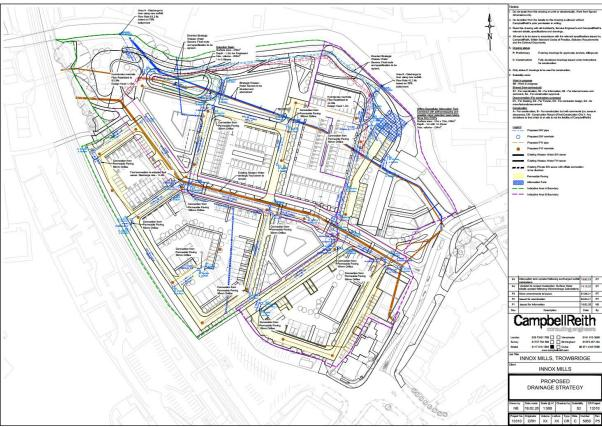


Figure 13 – Proposed Drainage Strategy

Having consulted with Wessex Water on the above proposals they have several concerns and have ultimately concluded that the current layout does not appear to be able to accommodate

strategic infrastructure crossing the site. However, this is an outline application with all matters reserved bar access. As such, the precise layout of the site is yet to be determined. It is therefore reasonable to assume that the layout submitted at reserved matters stage can be altered to find an acceptable diversion route for Wessex Water's strategic infrastructure that crosses the site.

In order to overcome Wessex Water's concerns revised details of the diversion routes would need to be agreed with the LPA. A condition stating that notwithstanding the details set out on the proposed drainage strategy the diversion routes need to be agreed with the LPA prior to the commencement of development would address this. Such submitted details would then be consulted upon with Wessex Water for their agreement. This would ensure no development can commence until this matter has been resolved to Wessex Water's satisfaction, and thus there concerns are ultimately addressed.

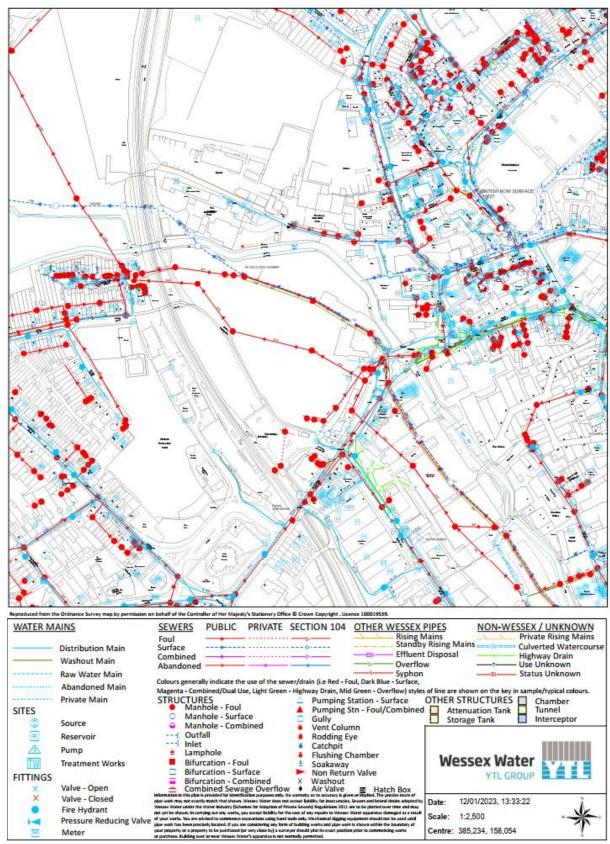


Figure 14 – Wessex Water Infrastructure

9.10 Environmental Impact

A Phase I Geoenvironmental Desktop Study' by Campbell Reith has highlighted many previous site uses on the site that pose a potential risk to groundwater and the adjacent River Biss. The report recommends that a detailed site investigation is undertaken. The EA support the need for this and therefore request conditions to enable this work to be undertaken as recommended, plus others to protect controlled waters. In this regard, conditions to cover the following are requested:

- Submission of a remediation strategy to deal with the risks associated with contamination
 of the site.
- Prior to use of the development a verification report demonstrating the completion of works set out in the approved remediation strategy needs to be submitted and approved.
- A condition to cover the eventuality that further contamination is identified that wasn't previously identified.
- A condition to ensure piling and other foundation methodologies using penetrative methods is not carried out other than with the written consent of the local planning authority.

These conditions are reasonable and necessary to ensure the protection of the water environment (River Biss) from pollution in line with paragraph 170 of the National Planning Policy Framework.

The Ecological Technical Note submitted by Engin confirms the presence of Japanese knotweed on the site. In light of this, the EA request a condition to manage the spreading of this invasive non-native species, noting that it is an offence to allow the spread of Japanese knotweed in the wild (Wildlife & Countryside Act, 1981 as amended). This condition is required for the aforementioned reason.

The EA note that the Landscape strategy (by Greenhalgh and dated August 2021) does not detail whether there will be any modifications to the riverbank itself. The riverbank currently consist of concrete walls, sheet piling & capping beams. Improvements to the river including removal of sheet piles, installation of coir rolls and planting of aquatic marginal plants has been approved previously on the site and this is something the EA wish to see here. As such, they recommend a condition is placed on any approval requiring the submission of a detailed management plan for the enhancement of the River Biss and its corridor to improve the biodiversity value of the river and its corridor, and contribute to biodiversity net gain. This request is reasonable and necessary.

To help reduce abstraction pressure on water resources and riverine ecosystems as well as contribute towards climate change resilience by minimising the impacts of drought, the EA suggest a water efficiency condition be applied to the permissions. The site is within Wessex Water's remit which is known to be a seriously water stressed area. In light of this and in the interests of sustainable development and climate change adaptation, this condition is necessary.

To ensure the prevention of pollution to the water environment (River Biss) during the course of construction, the EA have requested the submission a Construction Environmental Management Plan (CEMP). This can be left to condition. Noting that there is likely to be other consultees requesting this e.g., ecology, public protection and highways, the condition suggested by the EA will need to be amended to cover the concerns raised by other parties. This makes better sense than having a separate CEMP for each issue.

The Council's Public Protection team have no objection to the development provided the following elements are covered by condition to ensure appropriate levels of an environment free from obtrusive noise and other forms of pollution:

- 1. Prior to use commencing of any individual unit in The Brewery, The Dyehouse, Innox Mills, Innox Place, and Block A (convenience store) an assessment of the acoustic impact arising from (including mitigation) required to operate the use and any externally mounted plant needs to be carried out and submitted to the LPA for approval.
- 2. Prior to use commencing of any individual unit which requires mechanical air extraction or ventilation in The Brewery, The Dyehouse, Innox Mills, Innox Place and Block A (convenience store) a scheme of works for the control and dispersal of any atmospheric emissions, including odours, fumes, smoke & other particulates shall be submitted to and approved in writing by the Local Planning Authority.
- 3. Opening hours shall be restricted to 07:00 23:00 Monday to Sunday (including Bank Holidays) for units within The Brewery, The Dyehouse, Innox Mills, Innox Place, and Block A (convenience store).
- 4. Deliveries and collections shall be restricted to 08:00 21:00 Monday to Sunday (including Bank Holidays) at The Brewery, The Dyehouse, Innox Mills, Innox Place, and Block A (convenience store) no deliveries or collections shall take place outside of these hours.
- 5. No development shall commence on site until an Acoustic Design Scheme for the protection of the proposed dwellings from road traffic noise, railway noise and ground borne vibration is submitted to and approved in writing by the Local Planning Authority.
- 6. The submission and approval of a construction management statement (CMS).
- 7. The submission and approval of a ground contamination report.

The above conditions are reasonable and necessary to make the development acceptable in planning terms. However, it is noted that some of the conditions would need altering slightly to fit the phasing of the development etc.

In respect of condition 3, it is noted that some operators on the site may wish to operate later than 23:00hrs e.g., bars and restaurants. It is, therefore, recommended that this condition is altered to require a schedule of operating hours to be submitted to and agreed with the LPA prior to the occupation of any non-residential use on the site. This allows later hours to be considered on an individual basis by the LPA in consultation with Public Protection.

In respect of condition 6, the requirement set out by public protection can be added to the CEMP condition covering EA, Ecology and Highways issues.

Regarding condition 7, the reason for this will be added to the condition already requested by the EA. This will ensure the condition is designed to cover more than the control of polluted waters.

It is noted that the EHO has missed off The Old Chapel Building which is also intended for commercial use, as well as the commercial aspects within the outline proposals. This will need to be governed by the same conditions as The Brewery, The Dyehouse, Innox Mills, Innox Place, and Block A.

With the above conditions in place, the application would not have any unacceptable impact upon the amenities of the area – including existing and future occupants of this part of the town.

9.11 Ecological Impact

The River Biss and the railway corridor are both located within the yellow medium risk zone of the Trowbridge Bat Mitigation Strategy (TBMS). The yellow medium risk zone represents the areas where habitat has been shown to be of importance, or is highly likely to be of importance, for bats associated with the Bath and Bradford-on-Avon Bat SAC (Bechstein's, greater horseshoe and / or lesser horseshoe bats). Impacts will arise on individual sites and incombination with other sites as a result of loss and/degradation of habitat such as this which is of importance to the qualifying bats. The application site is also located within the greater horseshoe Core Buffer Zone. An Appropriate Assessment is therefore necessary to consider any potential significant effects on the Bath and Bradford on Avon Bat SAC due to the potential degradation of this habitat.

In addition to this, the Bat surveys have recorded bat roosts for lesser horseshoe (qualifying feature of the Bath and Bradford on-Avon Bat SAC), in the former factory buildings, close to the river. Results have indicated that the buildings (notably, the Cloth Mill) are inhabited by horseshoe bats all year round, and therefore of high conservation significance. Common pipistrelle bats have also been recorded roosting under roof tiles.

As the Cloth Mill is proposed to be demolished an artificial roost has been designed in an adjacent building (The Brewery). Bat boxes would also be incorporated on structures at appropriate locations around the site to mitigate for crevice dwelling species like common pipistrelle recorded on site and enhance biodiversity post-development. The Council's Ecologist has stated that the construction of both the artificial roost and installation of bat boxes must take place prior to demolition – this can be secured via planning condition.

Scrub and rough grassland in the northwest corner are physically well-connected with the railway corridor, which links to the surrounding countryside. In the survey of this area reptiles (notably slow worms) were recorded. The Council's Ecologist requested that sufficient alternative habitat is created to mitigate for the loss of the habitat on site. This has been achieved through providing a buffer zone along the railway corridor to incorporate reptiles. They have recommended that the mitigation strategy must be prepared prior to the commencement of the development and that it can be incorporated into the CEMP.

The Appropriate Assessment has been completed and Natural England consulted, and they concur with the conclusion that subject to the mitigation identified being secured, an adverse effect on the integrity of the Bath and Bradford on Avon Bats SAC can be avoided.

The above conclusions are drawn with the following conditions in mind:

- that the development is carried out in accordance with the Parameters Plan (PP) Drawing no. 128-005. P1 (Greenhalgh, 21.12.2023)
- that the replacement bat roost in Building D takes place prior to the commencement of demolition of the existing roost.
- The lesser horseshoe and common pipistrelle bat roost will be incorporated into the development in accordance with Bat Mitigation Proposal Drwg. No. 1249.4.FBW.05 (Keep Architecture, 26/07/2021) and Appendix 4 Artificial Briefing Note of the Ecological Mitigation Strategy (Engain, 13th October 2021) or as otherwise specified in a relevant European Protected Species Licence superseding this permission.
- Submission and approval of a CEMP prior to commencement of development

- Submission and approval of a Reptile Mitigation and Translocation Strategy prior to commencement of development
- Submission and approval of a LEMP prior to commencement of development
- · No external lighting to be installed unless details are first agreed with the LPA
- Submission and approval of a scheme for the removal of the Japanese Knotweed on the banks of the River Biss.

The requested conditions are reasonable and necessary to make the development acceptable in planning terms and to ensure the ongoing maintenance and management of the site for the benefit of ecology.

Overall, with these conditions and s106 in place, and the positive recommendation on the AA, it can be concluded that the development can proceed without unacceptable harm to protected species or priority habitats.

9.13 Highways / Rights of Way

Traffic Impacts associated with the development –

The Highways Officer's (LHA's/HO's) position on this is set out clearly in their consultation response. It is the HO's opinion that the development would have a severe impact on what is already a congested traffic network through the introduction of additional vehicles. In the absence of a suitable mitigation package to offset these additional movements, the HO has recommended that the application be refused (refusal reason 1 in their consultation response) on the grounds that:

".... the proposals present an additional traffic impact upon a highway network subject to continuing congestion thereby exacerbating existing highway vehicle capacity, reducing the attractiveness of walking and cycling routes as a result of congestion, increasing severance and reducing the reliability of local bus service provision in conflict with Core Strategy Policy 60, 61 and 62 and National Planning Policy Framework paragraph 111."

In reaching that conclusion, The HO has referred to paragraph 104 of the Framework which states that:

'Transport issues should be considered from the earliest stages of plan-making and development proposals, so that:

b) opportunities from existing or proposed transport infrastructure, and changing transport technology and usage, are realised – for example in relation to the scale, location or density of development that can be accommodated'.

It is the opinion of the LHA that this development, by virtue of its location and through the use of previously used transport infrastructure (Station Approach), has the potential to radically alter the congested nature of the localised network to secure betterment - but, that the application has not sought to do this.

Further to the above suggested reason for refusal, the LHA assert that the application should also be refused (refusal reason 2 in their consultation response) on the grounds that the:

"...planning submission makes selective consideration of the Local Highway Network omitting key junctions and infrastructure that directly influence local highway operation. The assessment of proposals is therefore considered insufficient to determine the suitability

of the highway network to accommodate additional development and contrary to Core Strategy Policy 60, 61 and 62."

With regards the above, the absence of the Bythesea Road/The Shires junction within the applications Transport Assessment (TA) undermines the technical acceptability of the TA, which seeks to determine the impact of the development on the localised network.

The current submission does not incorporate the adjoining station land or offer any other tested mitigation for consideration that would reduce the traffic impacts of the development. Therefore, in the absence of mitigation, the Highways Officer remains of the view that the scheme conflicts with Core Policies 60, 61 and 62 of the WCS.

It is the view of the applicant's Transport Consultant that development is always permissible in situations where congestion is already present, even if the capacity of the network has been reached. It has also been suggested by the applicants that the previously approved use on the site, which also did not provide the station access, would have generated a greater quantum of vehicular movements as it proposed a large supermarket with ancillary leisure uses. Accordingly, the consultant does not see the need for the comprehensive suite of mitigation that is set out by the Highways Officer in their response.

Delivery of the Railway Station Access to provide site mitigation for transport impacts –

The location of the application site adjacent to the railway station provides an opportunity to deliver improved access to the station via the proposed development. A consequence of this would be the ability to close the current station access on Stallard Street which would allow for highways improvement works to take place (these being the consolidation of the existing controlled pedestrian crossings on Bythesea Road and Stallard Street (both north and south) into a single signal-controlled junction, following the removal of the mini roundabout).

To this end, the Highways Officer has requested access is provided through the development to the Station Car Park via planning condition with obligations sought (£60,000) to enable the access works to be delivered. The highways enhancement works referred to above can only be delivered once the alternative station access is in place. To deliver the enhancements the LHA request a commuted sum of £450,000 be paid to the Council by the developer. The need for the highway enhancement is established through acknowledgment of existing congestion, accommodation of development traffic and the avoidance of rat-running/displacement. Such works would provide the necessary mitigation measures to address the increased traffic use arising from the development on Stallard Street and the wider network.

In the absence of securing the monies and obligations for this work, the Highways Officer has recommended a further refusal reason (refusal reason 3 in their consultation response) stating the following:

"The illustrative masterplan makes no consideration of vehicular access to the Railway Station thereby preventing any realistic mitigation to traffic movements on the local highway network and fails to maximise connectivity to a major transport hub, contrary to Core Strategy Policy 60, 61 and 62."

The applicant's position is that the delivery in full of the station access and highway improvement works is not necessary and/or reasonable given their views on the proposals impact. However, that is not to say that the applicant is unwilling to provide any of the above requirements. The Access and Land Use Parameters Plan (see Figure 7 above) shows a potential future access point into the Station Car Park from the development site. The Plan is

annotated stating that "the adopted road to be provided to site boundary to facilitate direct primary access to the Station Car Park in the event that the Council delivers the closure of Station Approach." It is also shown on the other parameter plan (see figure 6) with the same annotation and hatched in blue.

The road is to be provided right up to the boundary with no parcel of land in between which helps to prevent any form of ransom strip being created. Tracking was also submitted to demonstrate its suitability for rail replacement buses etc. The applicant considers that providing the access up to the boundary is a proportionate and reasonable response to the proposal's impact and allows the concerns of Wiltshire Highways to be delivered at a future date. It is of note that Network rail have no objections to the delivery of such an access subject to a third party covering the costs of the works and any legal agreements.

The parameter plan only secures the alignment, width and length of the road, not the details. To this end, if the application is to be approved a condition would be required to cover the details in line with that recommended by the Highways Officer in their response. The road would also need to be constructed in full upon occupation of a certain number of dwellings to avoid this part of the proposal simply not coming forward (as there is currently no requirement in legislation for a development to be finished – only a time limit on when it must commence). As a belt and braces approach, the s106 can cover the delivery of this access road as well, in line with the rail station access road obligation set out by the LHA in their response. It would also need to cover the issue of preventing any ransom strip.

Furthermore, it is clear that viability is affecting the delivery of this development and that the provision of the full set of obligations and works required by the Wiltshire Highways is something the applicants are claiming simply cannot be realised. The issue and relevance of viability is considered later in this report – and should be read alongside this section.

In light of the above, it is accepted that some element of the required mitigation work is being delivered by the applicant albeit well short of what the Highways Officer considers necessary to mitigate the full impacts of the development proposals. The harm identified here needs to be considered on the planning balance. However, it must be born in mind that this scheme is not without significant viability concerns and the applicant has asserted that s106 obligations as set out in the Highways Officer response cannot be met as a result. The commercial viability of the scheme will also need to be considered alongside this harm.

Site Sustainability and Sustainable Travel Options -

This is an edge of town centre location and, as such, the site is in close proximity to a range of local services and facilities with the site itself proposing to add to the current offerings. The current and proposed pedestrian and cycle infrastructure offers in principle, reasonable walking and cycling opportunities. However, the finer details would need to be controlled to ensure, amongst other things that the routes are designed to accommodate all abilities, with change of level, including steep ramps or steps avoided unless agreed with the authority. To this end, the condition suggested by the Highways Officer to submit a walking and cycling movement framework plan prior to commencement of development is considered reasonable and necessary. As an example, it is noted that there are level changes between the site and station with steps currently in situ which would need to be designed out to accommodate all abilities.

The site is also very accessible by public transport services being located next to the train station, a number of bus stops and a short distance from taxi ranks which further add to the sustainability credentials of the site.

In addition to pedestrian and cycle demands, in accordance with national and local direction, the details supporting the site should establish an EV charging strategy to maximise the use of sustainable private vehicles where active and public transport modes cannot accommodate necessary trips. The condition suggested by the LHA would address EV delivery on the site.

In addition, the LHA have requested that a specification plan be submitted for a Mobility Hub as part of a planning condition. This Hub would include as a minimum, real-time information for bus and rail transit, cycle parking including electric cycle charging points, electric vehicle fast and rapid charging points and car share parking bays. The delivery of such a Hub would further help to maximise the use of sustainable travel modes in compliance with Core Strategy Policy 60, 61 and 62 and therefore, this condition is also considered necessary and reasonable.

A Travel Plan is also required to be submitted to the LPA for approval for both the residential element of the scheme and the commercial. The scheme should signpost and encourage new residents and employees towards sustainable travel modes. The obligation suggested by the Highways Officer would cater for this, albeit without monetary commitments due to the aforementioned viability concerns.

Subject to the conditions above, there would be sufficient opportunities and signposting for future occupants to travel via sustainable modes as opposed to the private car as one should expect with a development of this nature.

Vehicular Access and Stallard Street Works -

The site access for vehicular traffic is as detailed in figure 15 below. It is the only vehicular access proposed into the site and is located more or less at the point of the existing vehicular access point. There are no objections to the principle of providing the access in this location and the layout shown above has been accepted. This is on the proviso that the full design and construction details of the proposed vehicular access are provided to the LPA as part of a planning condition for approval prior to commencement and, that those details are adhered to during construction and maintained thereafter. This condition is necessary to ensure a safe and sufficient vehicular access is provided in the interests of highway safety and in compliance with Core Strategy Policy 60, 61 and 62.

The access drawings also detail works to Stallard Street which include:

- Bus stop and shelter reconfiguration on eastern side of Stallard Street;
- Bus stop shelter provision on western side;
- Additional footway provision/widening;
- The provision of a delivery bay; and,
- The provision of a ghost turning lane

Naturally some of these works are required to facilitate the development but the additional footway and bus stop shelter would provide some public realm improvements to this part of Stallard Street that would weigh positively in the planning balance. That said, it is noted the Highways Officer has some concerns that the developer has not fully addressed the necessary highway improvements works in this part of the town to enhance walking and cycling connectivity with the site, to reduce site severance with routes to the Town Centre and to enhance public transport infrastructure. The HO has requested this is addressed as part of the 'River Biss Public Realm Design Guide' SPD and current planning policy.

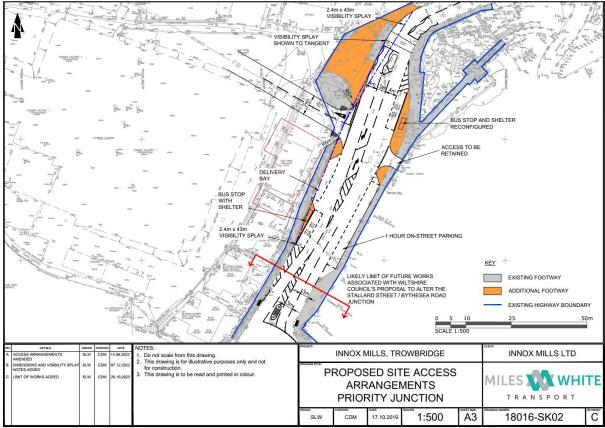


Figure 15 - Site Access Arrangements

Without such works, the HO has suggested a final reason for refusal (reason for refusal 5 in their consultation response). It states that:

"The proposals make limited consideration for necessary public realm improvements to enhance walking and cycling connectivity with the site, reduction of site severance with routes to the Town Centre and enhancement of public transport infrastructure contrary to Core Strategy Policy 61 and 61."

Construction Impacts -

Finally, the construction of the development and build out of the site would need to be closely monitored and secured, in order to avoid materially detrimental impact upon the local highway network and use of the Railway Station. The LHA request a CMS condition to control construction works. The requirements set out by the LHA can be incorporated into the wider CEMP condition already proposed by other consultees.

9.14 Financial Viability / Developer Contributions

Core Policy 3 (Infrastructure Provision) states that all new development should provide for the necessary infrastructure requirements arising from the proposal – these are what are normally the s106 matters. However, the policy also states that where there maybe issues around viability, then an independent viability assessment should be undertaken. On this assessment the policy specifically states the following –

.... If the viability assessment adequately demonstrates that development proposals are unable to fund the full range of infrastructure requirements, then the council will –

- i. prioritise seeking developer contributions
- ii. use an appropriate mechanism to defer part of the developer contributions requirement to a later date

Core Policy 43 states that on sites of 5 or more dwellings, affordable housing (AH) provision of at least 30% will need to be delivered. As the site is clearly over this threshold of 5 dwellings, AH should be provided. It is noted however that Core Policy 43 also states that:

"The provision of affordable housing may vary on a site-by-site basis taking into account evidence of local need, mix of affordable housing proposed and, where appropriate, the viability of the development."

Regarding viability of development in general, the RICS guidance entitled Financial Viability in Planning (2012) defines the term as:

'An objective financial viability test of the ability of a development project to meet its costs including the cost of planning obligations, while ensuring an appropriate Site Value for the landowner and a market risk adjusted return to the developer in delivering that project.'

The viability guidance in the national Planning Practice Guidance makes clear that the residual value generated by a development must be above the estimated benchmark land value (BLV) for comparable land in the local market for the site to be considered viable.

To accompany this application, a Viability Report has been submitted by Knight Frank. This has set out the abnormal costs that are relevant to the site (see table 3 below).

Abnormal Item	Cost
Demolition/Site Clearance	£750,000
Gas membrane	£350,000
600mm capping layer	£1,500,000
Contamination remediation	£500,000
Raising ground levels	£300,000
HV main diversion	£600,000
FW sewer diversion	£465,000
Allowance for existing services	£100,000
Knotweed removal	£50,000
Reinforce substructure (culvert)	£50,000
Bat roost	£10,000
TOTAL	£4,675,000

Table 3 - Abnormal Costs

It is largely due to these abnormal costs that the scheme's viability is jeopardised by the additional costs of affordable housing and other policy requirement contributions such as education, highways, and public open space. The viability report concludes in section 7 that:

- "7.1 Our appraisals clearly demonstrate that when a policy level of affordable housing is provided on site, development is made unviable, as a competitive return to the landowner cannot be provided.
- 7.2 Furthermore, when a nil affordable housing scenario is applied the scheme value still fails to exceed the BLV. We are therefore of the view that the scheme as presented is not viable with the inclusion of affordable housing."

In accordance with Core Policy 3 the viability report has been independently reviewed, and the review has reached a broadly similar conclusion stating:

"Following the above testing work it is my considered conclusion that the revised proposed development is unable to support any planning policy requirements."

In addition to the above, the applicant's valuer has provided a spreadsheet to demonstrate the impact of 4 different scenarios with a nil provision of affordable housing. These are:

- 1. No financial s.106 contributions
- 2. The applicant's proposed s.106 contribution of £50,000.00
- 3. The total cumulative requested s.106 contribution package: £2,674,610.00
- 4. The total cumulative requested s.106 contribution package less the education contributions: £785,704.00

Under all scenarios the proposal has been found to fall below the benchmark land value (BLV).

Accordingly, it is the view of officers that the application should be determined on the basis of there being no affordable housing provision and largely without any of the other contributions that have been requested by consultees. Of course, it follows that without providing affordable housing or policy required contributions the scheme will conflict with a number of Core Strategy policies. However, these conflicts must be considered in the context of the overarching Core Policy 3 (Infrastructure Provision) which, as explained above, does allow for reduced, or even no, infrastructure provision where there is non-viability.

In light of the significant impact viability has had on the ability to deliver the necessary infrastructure and AH associated with the proposal, and with regard to Core Policy 3, the Council's viability assessors have stated that later review of the viability of the scheme would be prudent stating that:

".... a review clause might be appropriate as a condition of the permission, in line with paragraph 009 of the PPG Review mechanisms are not a tool to protect a return to the developer, but to strengthen local authorities' ability to seek compliance with relevant policies over the lifetime of the project."

This can be built into the s106 legal agreement to enable a review of the scheme's viability post permission. Notably, this would look at the abnormal costs identified in Table 3 to see if the actual costs were as high as the estimates, and it would also take account of any changes in the property market. Should a lower cost figure be reached for say site clearance and remediation than was estimated, then a mechanism such as an overage clause can ensure that money is provided to the LPA to deliver infrastructure in any event - e.g. off-site AH provision or highways works.

Despite the conclusions of the viability report, it should be noted that the scheme is still delivering a substantial package of benefits/contributions to the town and these will also need to be weighed in the planning balance alongside the policy conflicts referred to in this section. These benefits include, but are not limited to the following:

 Certainty of regeneration of a brownfield site that has been derelict for over a decade, offering a mixed-use development with public open space and public realm improvements.

- A package of s278 highways works to Stallard Street to deliver highway safety and public realm improvements.
- Safeguarding of a route into the Station Car Park to enable the existing Station Approach
 to be closed off (works to be carried out by the Council at a future date, tbc) improving
 traffic flows and highway safety in this part of the town as well offsetting the impacts of
 the development.
- The restoration of heritage assets on the site and their long-term safeguarding through allowing appropriate new uses.

The above benefits – and notably the regeneration of a long term, derelict site – must be weighed against the inability of the proposal to deliver infrastructure and related contributions. Even without the infrastructure and related contributions the site would still deliver significant benefits for Trowbridge and act as a catalyst for further re-development schemes and investments in the town. These benefits will not otherwise materialise if the contributions are insisted upon and/or the application is refused for this reason as the resulting non-viability and uncertainty would prevent the development from happening and so the status quo would remain – that is, a derelict and unsightly site positioned in a key area with an uncertain prospect for the future.

Furthermore, it would not be the first brownfield site to be granted consent with no policy required contributions. A local example of where this has happened is Kingston Mills in Bradford on Avon which had similar contaminated land issues that required significant expenditure on remediation, and which so resulted in no affordable housing delivered through s106 (although see further comment below concerning Homes England separate funding of affordable housing).

9.15 Community Infrastructure Levy (CIL)

The new dwellings would be liable for CIL in any event. The site would fall under charging zone 2 where the sum equates to £55 per square metre of residential floor space created. Floor space calculations can only be provided at detailed design stage and thus CIL calculations would happen at reserved matters stage.

10. S106 Obligations

This section of the report must be read with due regard to the matters addressed in paragraph 9.14 above. The confirmed non-viability of the proposed development if expected to provide affordable housing and other infrastructure financial contributions is a material consideration to be weighed on the planning balance.

Core Policy 3 advises that 'All new development will be required to provide for the necessary on-site and, where appropriate, off-site infrastructure requirements arising from the proposal. Infrastructure requirements will be delivered directly by the developer and/or through an appropriate financial contribution prior to, or in conjunction with, new development. This Policy is in line with the tests set under Regulation 122 of the Community Infrastructure Levy Regulations 2010, and Paragraph 57 of the National Planning Policy Framework. These are:

- Necessary to make the development acceptable in planning terms
- Directly related to the development; and
- Fairly and reasonably related in scale and kind to the development

The infrastructure items listed below are those that are relevant to the application site and have been raised by consultees as necessary in order to mitigate the impact of the proposed scheme.

Affordable Housing

CP43 states that on sites of 5 or more dwellings affordable housing provision of at least 30% will be needed to be provided and transferred to a Registered Provider. CP45 also requires affordable dwellings to address local housing need and to incorporate a range of different types, tenures, sizes of homes in order to create a balanced community. CP46 requires in suitable locations, new housing to meet the needs of vulnerable people.

A scheme of this size would generate the need to provide 76 AH units at nil subsidy. However, in light of the conclusions of paragraph 9.14, AH cannot be delivered on site at nil subsidy and therefore it is concluded that this is cannot required in the s106.

This said, it should be noted that the housing delivery partner that the applicant is working with is likely to deliver as much as 50% of the homes as grant funded AH. Noting that this is a brownfield site, it would be potentially eligible for funding from Homes England which would mean that there could in any event be AH on site, albeit not as a requirement of the s106. A comparative example of where this has happened is the Kingston Mill development in Bradford on Avon where through grant funding by Homes England the scheme did end up delivering 30% AH.

Recreation and Open Space

The principle of obtaining quality open spaces and opportunities for sport and recreation is stated in paragraph 98 of the NPPF. Saved Policy LP4 of the Leisure and Recreation DPD states that where new development (especially housing) creates a need for access to open space or sport/recreation provision an assessment will be made as to whether a contribution to open space or sport recreation is required. Saved Policy GM2 of the Leisure and Recreation DPD requires the management and maintenance of new or enhanced open spaces, to be delivered through s106.

The proposal generates a public open space (POS) requirement of 8,487.5m² with 430.11m² of this as equipped play area, all of which should be secured in perpetuity. As this cannot all be provided on site, the shortfall of 1760.2m² should be made up as an off-site contribution of £61,378.17 (1760.2m² x £34.87 (cost of provision per m²)) towards Stallard Recreation Field. A leisure contribution of £57,348.00 is also required for the upgrade of Stallard Recreation Field.

In light of the conclusions of paragraphs 9.14, no recreation or leisure contributions can be sought. However, a management company is still required to maintain the onsite POS that is proposed, and this will need to be included in the s106.

Education

The NPPF (paragraph 95) encourages Local Authorities to ensure that sufficient choice of school places is available to meet the needs of existing and new communities. In order to ensure this, Core Policy 3 lists the provision of education as a priority 1 theme where it is required due to the impacts of a development proposal.

Early Years - A contribution of £385,484 is required to go towards the funding of 22 pre-school places within the area. The Early Years Officer has advised that the existing Early Years

provision will not be able to support the needs of additional families requiring Early Years and childcare in this area as they are all operating at high capacity.

Primary School – This development would result in a need for 51 primary school places. This translates to a total financial contribution of £956,658 (51 x £18,758) which would be used towards expanding the local Primary Schools.

Secondary School – There is currently no spare capacity at a secondary level in the Trowbridge area (Clarendon, John of Gaunt and St Augustine's RC Schools). The proposal would generate a need for 36 places at a cost of £22,940. A total contribution of £825,840 would therefore be required which will be put towards the provision of a new secondary school to serve Trowbridge.

Again, in light of the conclusions of paragraphs 9.14, no education contributions can be sought from this development.

However, it should be noted the Department for Education (DfE) have produced guidance for securing developer contributions towards education in August 2023 which addresses viability issues with new development. It sets out that in circumstances where development viability is so poor that planning obligations cannot be secured, there is a potential safeguard in place to fund school places. This is referred to in the document as Basic Need Funding.

Refuse

The Wiltshire Core Strategy at para 4.41 Core Policy CP3 identifies sustainable waste management facilities as essential components of daily life and therefore critical to delivering our strategic goal of building more resilient communities. Waste management is listed as place shaping infrastructure under priority theme 1 of Core Policy 3 of the WCS.

A contribution of £32,306 (see Waste and Collection: Guidance for Developers for how this has been costed out) would be required to provide the new dwellings with adequate waste and recycling bins. This is in conformity with the Wiltshire Council Waste Collection Guidance for New Development.

However, in light of the conclusions of paragraphs 9.14, no waste and recycling contributions are being sought from this development.

Public Art

An indicative public art contribution figure (based on £300 per dwelling) for the applicant to deliver the integration of public art for this site would be £76,500 for up to 255 dwellings.

In view of the conclusions of section 9.14, no public art contribution can be sought for this development. However, the DAS sets out some of the ways the proposal can reflect the history of the site – e.g. through the use of teasel art work in benches and by laying block paving in weaving patterns to reflect the former mill industries that operated on the site. It is therefore considered that a scheme could be delivered via condition rather than a financial contribution with measures such as those examples referred to above being provided as the scheme of public art.

Highways

WCS Core Policy 61 states that, where appropriate, contributions will be sought towards sustainable transport improvements and travel plans will be required to encourage the use of sustainable transport alternatives. CP 63 identifies transport strategies for Wiltshire's Principal Settlements which seek to achieve a major shift to sustainable transport by helping to reduce reliance on the private car and by improving sustainable transport alternatives. Part of the funding for these strategies is to be derived from developer contributions. Such requirements are also listed under Core Policy 3 as infrastructure priory theme 1. Accordingly, the following planning obligations are sought by the LHA:

- £60,000 or lesser sum thereafter agreed, for the completion of road infrastructure between on-site roads and the Railway Station Car Park facility.
- The requirement to enter into a Highway Dedication agreement (Section 38 Highway Act 1980) with the Local Highway Authority to dedicate constructed roads and footways connecting the site vehicular access to the Railway Station Car Park.
- £50,000 towards the design development of a scheme of works to remove Stallard Street/Bythesea Road roundabout and consolidation of pedestrian crossing facilities into a single signal controlled junction facility.
- A Contribution of £400,000 to the Highway Authority for the construction and completion of the Highway Enhancement works.
- Provision of Green Travel Vouchers at a minimum of £300 per dwelling to encourage more sustainable travel choices.
- £1000 cycle map contribution to provide printed cycle maps for inclusion in travel packs for each dwelling as associated with the Travel Plan.
- A Travel Plan Monitoring Contribution of £7000 to be paid upon first occupation

A more detailed explanation of the contributions and trigger points is detailed in the LHA consultation response.

Such contributions are considered necessary to mitigate the impacts of the development on the surrounding highways network, to encourage more sustainable travel movements to and from the development, to deliver highway improvements to the town and provide better connectivity to Trowbridge Train Station.

In the context of the conclusions of section 9.14, the applicant is unable - due to the viability issue - to provide the highways works commuted sums. However, the applicant is agreeable to provide a link and access (and/or the land for these) within the site as far as the Station car park. It is noted the Highways Officer details an obligation to enter into a Highway Dedication agreement (Section 38 Highway Act 1980) with the Local Highway Authority to dedicate constructed roads and footways connecting the site vehicular access to within 2m of the site boundary with the Railway Station Car Park. And that:

"The road shall be complete to at least base course before any occupation of any dwelling served from the road and fully complete prior to the occupation of the last dwelling to be occupied that provides frontage to the road. The dedication Agreement shall also include the dedication of intervening land between the constructed road and the boundary and the landowner/developer (as appropriate) shall provide unfettered access to the land to the Highway Authority from commencement of development for purposes of extending the constructed or planned road."

In order to safeguard the delivery of this road, it is important to ensure that the land required would be transferred to the Council at nil cost. With this safeguarding measure built into the s106, the Council would not be at risk of being ransomed to create the access over the land.

This obligation does not refer to a commuted sum and is necessary to ensure the delivery of the access road which when implemented would mitigate the impact of the development. It is therefore considered reasonable for this element to be part of the s106.

Review Mechanism

This is necessary given the abnormal costs affecting the site which have led to the viability issues. The review of viability would need to occur prior to the occupation of the 200th dwelling to determine whether the actual abnormal costs are less than the initial estimates and to take into account any changes in market conditions.

If the abnormal costs are less than those estimated or market conditions improve, then the applicant would need to agree with the Council that surplus funds would be used against any of the s106 requests that have been identified in this report e.g., to provide off-site leisure contributions, or provide some of the highways commuted sums.

11. Conclusion (The Planning Balance)

At the heart of the NPPF there is a presumption in favour of sustainable development requiring local planning authorities to approve development proposals that accord with an up-to-date development plan without delay; and where there are no relevant development plan policies, or the policies which are most important for determining the application are out-of-date, permission should be granted unless (taken from paragraph 11d of the NPPF):

- The application of policies in the NPPF that protect areas or assets of particular importance provides a clear reason for refusing development proposed; or
- any adverse impacts of doing so would significantly and demonstrably outweigh the benefits, when assessed against the policies in the NPPF taken as a whole;

With regards to the above, the plan is not up-to date in all aspects as the Council finds itself without a 5YRHLS and so paragraph 11d is engaged. But notwithstanding this, the proposal is considered to accord with the development plan when taken as whole.

In relation to the first bullet point of paragraph 11d, it has not been found that the application of policies within the Framework that protect areas or assets of particular importance provides a clear reason for refusing the application.

In light of the above, the second bullet point of paragraph 11d is engaged which means that, any harm identified must be significant and demonstrable if it is to be considered grounds to refuse the application.

In order to reach a recommendation on the application, it is clear from this report that the following applies:

- The application site occupies an important position in the town and its redevelopment should be seen as a priority.
- Successful redevelopment of the site is fundamental in achieving the aims and objectives set out in Core Policy 28 of the WCS.
- There are a number of significant constraints within and around the site which limit the number of viable options.
- The current application represents a viable and funded scheme which the applicant assures is capable of delivery.

With this in mind, it is clear that the fundamental need to develop this site is a consideration to be given substantial weight on the planning balance, and that the constraints mean that opportunities to achieve this are limited; this is evident from the planning history. In this background, the following benefits and harms are noted.

The benefits

Regeneration of a derelict brownfield site adjacent to the town centre -

This is a comprehensive proposal to redevelop the site providing not just housing but commercial floor space, new public open space alongside the River Biss and additional pedestrian and cycle connections to the wider network. It would see the heritage assets on the site restored and there long-term vitality and viability safeguarded. The regeneration of the site would remove an eyesore from the town and undoubtedly act as a catalyst for further regeneration proposals in Trowbridge. The proposal is considered to be a significant improvement over the previously proposals for the site. This point should be afforded substantial weight.

Provision of market housing to address 5YRHLS shortfall -

Given the lack of a 5YRHLS within the county and the widely acknowledged nationwide housing crisis, the provision of 255 dwellings is a consideration to be given significant weight. The development would make a very important contribution to the Council's housing land supply.

Economic growth and expenditure -

The NPPF at paragraph 81 states that "significant weight should be placed on the need to support economic growth and productivity..." The scheme would see significant investment in this part of Trowbridge with notably new commercial floor space, which when occupied would provide jobs and economic expenditure in the town, and encourage regeneration and growth in other areas.

There would also be a boost to the economy through the provision of associated construction jobs with a development of this scale. The construction industry has been highlighted by the government as one of the key areas for growth post pandemic and more generally. Positive weight can also be attributed to the economic expenditure from future occupants of the development within the local economy. These economic benefits should be afforded significant weight.

The 'harms'

As noted above, any harm identified would need to be both significant and demonstrable in order to justify refusing the planning application.

Certain detailed policies of the Core Strategy are not complied with because they require financial contributions or obligations that the development is unable to meet for viability reasons. The obligations/contributions are required to mitigate the full impacts of the development. The policies are as follows:

- Core Policy 3 the development does not provide the infrastructure required to mitigate the impacts of the development (e.g. those referred to in Section 10 of this report), although the application has demonstrated the non-viability as required by this policy.
- Core Policy 43 Affordable Housing not providing 30% of the dwellings as affordable.
- Core Policy 52 Green Infrastructure not making the full provision for accessible open spaces in accordance with the requirements of the adopted Wiltshire Open Space Standards.
- Core Policy 60 & 61 Transport and new development not providing contributions towards sustainable transport improvements to encourage the use of sustainable transport alternatives.
- Core Policy 60 & 61 Development impacts on the transport network not providing the
 mitigation measures to offset any adverse impacts on the transport network during the
 operational stage of the development.

Ordinarily, this conflict should be afforded significant weight. Notably the impacts upon the local highway network as a result of the extra vehicles born out of the proposal. However, Core Policy 3 caters for this scenario and requires an 'open book' viability assessment which has been carried out and which concludes that the development would be unviable with affordable house and other developer contributions.

In light of Core Policy 3 allowing for contributions not being met in full if there are viability concerns, the conflict with the policies identified above can be given less weight. The scheme simply would not be deliverable if they were to be insisted upon. The site would then in all probability remain derelict and the benefits the scheme would deliver would not be realised. This is arguably a worse outcome.

Furthermore, it should be noted that the site may deliver affordable housing by other grant funding (a realistic prospect that has played out at other sites e.g., Kingston Mill). Open space is provided on site, albeit it is falling short of the full policy requirements by a relatively modest amount. The provision of the access up to the Station Car Park boundary coupled with the s278 works on Stallard Street would provide a small proportion of the mitigation package required to offset the impacts of the development on the highway network. It is also relevant that funding can potentially be secured from the DfE to fund new school places where viability is preventing a developer from addressing such costs directly with the LPA.

Additionally, through the detailed design process at REM stage, the use of appropriately worded planning conditions, and via the s106 obligations outlined in Section 10, some further mitigation of impacts is possible.

Neutral

It is noted that lack of identified harm against other policies of the WCS is not a benefit of the scheme but would be a neutral aspect of it. The lack of technical land use objections and the conformity with other policies of the development plan are therefore neutral on the balance.

Conclusion

It is considered that the substantial benefits of revitalising a site that has been a derelict eyesore for years outweighs its inability to delivery all the desired/required mitigation. Notably the following benefits -

- the regeneration of the site;
- the safeguarding of heritage assets;
- economic growth and expenditure; and,
- the provision of market housing.

In the context of paragraph 11d)ii it is, therefore, concluded that the harm identified, does not significantly or demonstrably outweigh the benefits that this development would deliver.

It is recommended that the hybrid application for full and outline planning permission and the associated listed building consent application is, therefore, approved subject first to the satisfactory completion of a s106 legal agreement containing the obligations identified in section 10 of this report and subject to planning conditions.

RECOMMENDATION:

That the Head of Development Management be authorised to grant planning permission and listed building consent subject to first completion of a planning obligation/Section 106 agreement covering the matters set out in this report and as summarised below, and subject also to the planning conditions listed further below.

Planning Obligations

- Securing a review of the viability of the scheme prior to occupation of the 200th dwelling
- Safeguarding the provision of the Station Car Park link road and access to ensure no ransom strip is formed and that any land required to facilities it is transferred to the Council at nil cost.
- The setting up of a management company to manage all the public open space and strategic landscaping within the site as well as ensuring it is managed in accordance with the approved LEMP details.

Full and Outline Planning Conditions

- The development hereby permitted shall be begun either before the expiration of three years from the date of this permission, or, where relevant, before the expiration of two years from the date of approval of the last of the reserved matters to be approved, whichever is the later.
 - REASON: To comply with the provisions of Section 92 of the Town and Country Planning Act 1990 as amended by the Planning and Compulsory Purchase Act 2004.
- With regard to those elements of the application in outline form, no development shall commence on those parts of the site until details of the following (in respect of which approval is expressly reserved) have been submitted to, and approved in writing by, the Local Planning Authority:
 - (a) The scale of the development; (b) The layout of the development;
 - (c) The external appearance of the development;
 - (d) The landscaping of the site;
 - (e) The means of access to the site.

The development shall be carried out in accordance with the approved details.

REASON: The application was made in part for outline planning permission and is granted to comply with the provisions of Section 92 of the Town and Country Planning Act 1990 and Article 5 (1) of the Town and Country Planning (Development Management Procedure) (England) Order 2015.

With regard to those elements of the application in outline form, an application for the approval of all of the reserved matters shall be made to the Local Planning Authority before the expiration of three years from the date of this permission.

REASON: To comply with the provisions of Section 92 of the Town and Country Planning Act 1990.

4 The development hereby permitted shall be carried out in accordance with the following approved plans and documents:

Location, demolition and application type plans:

- Dwg Ref: Site Location Plan: 1249-E-001
- Dwg Ref: Demolition Plan: 1249/E/003
- Dwg Ref: Boundaries for the Application: 12149.E.002

Parameter Plans:

- Dwg Ref: Phasing Parameter Plan: 1249-P-005
- Dwg Ref: Parameter Plan: 128-005-P3
- Dwg Ref: Land Use Parameter Plan: 1249-P-003
- Dwg Ref: Height Parameter Plan: 1249-P-004

Access and Drainage Plans:

- Dwg Ref: Proposed Stallard Street Access: 18016-SK02 Rev C
- Dwg Ref: Proposed Drainage Plan: 13310-CRH-XX-XX-DR-C-5050-P

Innox Mills Building:

- Dwg Ref: 1249.2.IMW.01 Innox Mills Works Ground Floor Plan
- Dwg Ref: 1249.2.IMW.02 Innox Mills Works First Floor Plan
- Dwg Ref: 1249.2.IMW.03 Innox Mills Works Second Floor Plan
- Dwg Ref: 1249.2.IMW.04 Innox Mills Works Third Floor Plan
- Dwg Ref: 1249.2.IMW.05 Innox Mills Works Elevations

Innox Place Building:

- Dwg Ref: 1249.3.IPW.01 Innox Place Works Ground Floor Plan
- Dwg Ref: 1249.3.IPW.02 Innox Place Works First Floor Plan
- Dwg Ref: 1249.3.IPW.03 Innox Place Works Second Floor Plan
- Dwg Ref: 1249.3.IPW.04 Innox Place Works Elevations

The Brewery and Dyehouse Buildings:

- Dwg Ref: 1249.4.FBW.01 Factories Building Works Ground Floor Plan
- Dwg Ref: 1249.4.FBW.02 Factories Building Works First Floor Plan
- Dwg Ref: 1249.4.FBW.03 Factories Building Works Second Floor Plan
- Dwg Ref: 1249.4.FBW.04 Factories Building Works Elevations
- Dwg Ref: 1249.4.FBW.05 Bat Mitigation Proposal

The Cloth Factory Building:

- Dwg Ref: 1249.5.CFW.01 Cloth Factory Existing Ground Floor Plan
- Dwg Ref: 1249.5.CFW.02 Cloth Factory Existing First Floor Plan
- Dwg Ref: 1249.5.CFW.03 Cloth Factory Existing Second Floor Plan
- Dwg Ref: 1249.5.CFW.04 Cloth Factory Existing Elevations

The Gateway Building:

- Dwg Ref: 1249.HT.BlockA 100 Gateway Building Lower GND Floor Plan
- Dwg Ref: 1249.HT.BlockA 101 Gateway Building Upper GND Floor Plan
- Dwg Ref: 1249.HT.BlockA 102 Gateway Building First Floor Plan
- Dwg Ref: 1249.HT.BlockA 103 Gateway Building Second Floor Plan
- Dwg Ref: 1249.HT.BlockA 104 Gateway Building Third Floor Plan
- Dwg Ref: 1249.HT.BlockA 200 Gateway Building Front Elevation
- Dwg Ref: 1249.HT.BlockA 201 Gateway Building Rear Elevation
- Dwg Ref: 1249.HT.BlockA 202 Gateway Building Side Elevations
- Dwg Ref: 1249.HT.BlockA 203 Gateway Building Stallard Street Elevation

The Old Chapel Building:

- Dwg Ref: 1249.HT.OC.100 Old Chapel Floor Plans
- Dwg Ref: 1249.HT.OC.200 Old Chapel Proposed Elevations

REASON: For the avoidance of doubt and in the interests of proper planning.

Those elements of the application subject to the outline application shall be carried out in general accordance with the design and layout principles in the following:

Dwg Ref: Innox Mills Design and Access Statement (August 2021)

Dwg Ref: 1249.P001 Illustrative Masterplan

REASON: For the avoidance of doubt and in the interests of proper planning.

- 7 The development hereby permitted shall make provision for the following:
 - (a) Up to 255 dwellings;
 - (b) Up to 4078 sqm of commercial space;
 - (c) Public open space to be sited, laid-out and equipped in accordance with the West Wiltshire Leisure and Recreation DPD (or any subsequent replacement DPD); and to include at least 6,727.3 sq m of general public open space and at least 430.11 sq m of equipped play space.

The 'layout of the development' (as to be submitted and approved under condition no. 2) shall accommodate the above broadly in accordance with the Illustrative Masterplan (no. 1249.P.001) and the Parameter Plan (128-005).

Prior to commencement of the development, a programme, or phasing plan (in accordance with drawing No. 1249.P.005 – Phasing Parameter Plan), for the delivery and completion of the dwellings, the commercial space and the public open space(s) shall be first submitted to, and approved in writing by, the local planning authority. The dwellings, the commercial space and the public open space(s) shall then be delivered and completed in accordance with the approved programme.

REASON: To ensure the creation of a sustainable development which is in character with its surroundings and in accordance with the terms of the planning application.

- 8 No development approved by this planning permission shall commence until a remediation strategy to deal with the risks associated with contamination of the site in respect of the development hereby permitted, has been submitted to, and approved in writing by, the local planning authority. This strategy will include the following components:
 - 1. A preliminary risk assessment which has identified:
 - a. all previous uses
 - b. potential contaminants associated with those uses
 - c. a conceptual model of the site indicating sources, pathways and receptors
 - d. potentially unacceptable risks arising from contamination at the site
 - 2. A site investigation scheme, based on (1) to provide information for a detailed assessment of the risk to all receptors that may be affected, including those off-site.
 - 3. The results of the site investigation and the detailed risk assessment referred to in (2) and, based on these, an options appraisal and remediation strategy giving full details of the remediation measures required and how they are to be undertaken.
 - 4. A verification plan providing details of the data that will be collected in order to demonstrate that the works set out in the remediation strategy in (3) are complete and identifying any requirements for longer-term monitoring of pollutant linkages, maintenance and arrangements for contingency action.

Any changes to these components require the written consent of the local planning authority. The scheme shall be implemented as approved.

REASON

To ensure ensure that risks from land contamination to the future users of the land and neighbouring land are minimised, together with those to controlled waters, property and ecological systems, and to ensure that the development can be carried out safely without unacceptable risks to workers, neighbours and other offsite receptors.

Prior to any phase of development being brought into use, a verification report demonstrating the completion of works set out in the approved remediation strategy and the effectiveness of the remediation shall be submitted to, and approved in writing, by the local planning authority. The report shall include results of sampling and monitoring carried out in accordance with the approved verification plan to demonstrate that the site remediation criteria have been met.

REASON

To protect the water environment from pollution in line with paragraph 170 of the National Planning Policy Framework.

If, during development, contamination not previously identified is found to be present at the site then no further development (unless otherwise agreed in writing with the local planning authority) shall be carried out until a remediation strategy detailing how

this contamination will be dealt with has been submitted to, and approved in writing by, the local planning authority. The remediation strategy shall be implemented as approved.

REASON

To protect the water environment from pollution in line with paragraph 170 of the National Planning Policy Framework.

No drainage systems for the infiltration of surface water to the ground are permitted other than with the written consent of the local planning authority. Any proposals for such systems must be supported by an assessment of the risks to controlled waters. The development shall be carried out in accordance with the approved details.

REASON

To protect the water environment from pollution in line with paragraph 170 of the National Planning Policy Framework.

Piling and other foundation methodologies using penetrative methods shall not be carried out other than with the written consent of the local planning authority. The development shall be carried out in accordance with the approved details.

REASON

To protect the water environment from pollution in line with paragraph 170 of the National Planning Policy Framework.

No development shall commence until a management plan for the treatment and monitoring of Japanese knotweed on the site has been submitted and approved by the LPA. The plan shall be submitted as agreed.

REASON

It is an offence to allow the spread of Japanese knotweed in the wild (Wildlife & Countryside Act, 1981 as amended).

No development shall commence until a detailed management plan for the enhancement of the River Biss and its corridor is submitted and approved by the Local Planning Authority, in consultation with the Environment Agency. This shall include the provision of an 8m wide buffer strip alongside all banks of the river within the site. The management plan shall be implemented as agreed.

REASON

To improve the biodiversity value of the river and its corridor, and contribute to biodiversity net gain.

No development approved by this permission shall be commenced until plans and cross-sections, to demonstrate that finished floor levels across the site are set to at least 300mm above the 100yr 35% climate change flood level, have been submitted to and approved in writing by the local planning authority, in consultation with the Environment Agency. The agreed plans shall be fully implemented in any timescales agreed.

REASON

To reduce the risk of flooding to people and property.

There shall be no development or ground raising on existing land within the flood zone 3 35%cc outline as per the submitted model outputs. If ground raising or reprofiling is necessary no development approved by this permission shall be commenced until an updated flood risk model and detailed plans are submitted to, and approved in writing by the local planning authority, in consultation with the Environment Agency. The agreed plans and ground treatment shall be implemented as agreed.

REASON

To ensure flood risk is not increased.

INFORMATIVE - Environmental permit

The Environmental Permitting (England and Wales) Regulations 2016 require a permit or exemption to be obtained for any activities which will take place:

- on or within 8 metres of a main river (16 metres if tidal)
- on or within 8 metres of a flood defence structure or culverted main river (16 metres if tidal)
- on or within 16 metres of a sea defence
- involving quarrying or excavation within 16 metres of any main river, flood defence (including a remote defence) or culvert
- in a floodplain more than 8 metres from the river bank, culvert or flood defence structure (16 metres if it's a tidal main river) and you don't already have planning permission

For further guidance please visit https://www.gov.uk/guidance/flood-risk-activities-environmental-permits or contact our National Customer Contact Centre on 03708 506 506 (Monday to Friday, 8am to 6pm) or by emailing enquiries@environment-agency.gov.uk. The applicant should not assume that a permit will automatically be forthcoming once planning permission has been granted, and we advise them to consult with us at the earliest opportunity.

No development approved by this permission shall be commenced until plans, drawings and cross-sections showing a vehicular access point, including a suitable ramp down to the River Biss channel, have been submitted to and approved in writing by the local planning authority, in consultation with the Environment Agency. The approved plans/drawings/cross-sections shall be implemented as agreed.

REASON

To allow the Environment Agency to safely maintain the River Biss channel in order to prevent any increase in flood risk to the development site and surrounding areas.

INFORMATIVE

- Access must be for Environment Agency vehicles via a road through the development and must be available/accessible 24 hours a day, every day of the year
- Access must be at least 5 metres wide
- The ramp gradient must have a 1 in 12 slope
- Surfacing must be grasscrete down to below-normal river level
- Edge protection fencing must be provided
- Access to the river channel should be for use by the Environment Agency only. We would prefer it to be gated off and locked with our padlock.

We would encourage the developer to work with our Asset Performance team on the details of the design at an early stage. The developer should first email Sustainable Places on swx.sp@environment-agency.gov.uk to arrange contact.

The dwellings shall be constructed to meet as a minimum the higher Building Regulation standard Part G for water consumption limited to 110 litres per person per day using the fittings approach.

REASON: The site is in an area of serious water stress requiring water efficiency opportunities to be maximised, to mitigate the impacts of climate change in the interests of sustainability, and to use natural resources prudently in accordance with the National Planning Policy Framework.

INFORMATIVE

18

The development should include water-efficient systems and fittings. These should include dual-flush toilets, water butts, water-saving taps, showers and baths, and appliances with the highest water efficiency rating (as a minimum). Greywater recycling and rainwater harvesting should be considered.

The development hereby permitted shall be carried out in accordance with the Parameters Plan (PP) Drawing no. 128-005. P1 (Greenhalgh, 21.12.2023). This document will form the basis for the site layout and will not be altered at Reserved Matters without detailed justification based on additional habitat and wildlife species surveys.

REASON: To protect the ecology on the site

As Building E will be demolished under an EPS Mitigation Licence, an artificial roost has been designed into an adjacent building (Building D). This replacement bat roost in Building D which is located within the River Biss 15m buffer zone will take place prior to the commencement of demolition of the existing roost.

The lesser horseshoe and common pipistrelle bat roost will be incorporated into the development in accordance with Bat Mitigation Proposal Drwg. No. 1249.4.FBW.05 (Keep Architecture, 26/07/2021) and Appendix 4 Artificial Briefing Note of the Ecological Mitigation Strategy (Engain, 13th October 2021) or as otherwise specified in a relevant European Protected Species Licence superseding this permission. The installation of these bat roosts and access features will be supervised by a professional ecologist and this part of the condition will be discharged when photographic evidence of installed features have been submitted to and approved in writing by the local planning authority. These bat roosts and access points will continue to be available for bats for the lifetime of the development.

REASON: To mitigate for impacts to bats arising from the development

- The development hereby approved shall not commence until a Construction and Environmental Management Plan (CEMP) has been submitted to and approved in writing by the local planning authority. The CEMP shall include details of the following relevant measures:
 - i. An introduction consisting of a construction phase environmental management plan, definitions and abbreviations and project description and location;
 - ii. A description of management responsibilities:
 - iii. A description of the construction programme;

- iv. Site working hours and a named person for residents to contact including telephone number;
- v. Detailed Site logistics arrangements;
- vi. Details regarding parking, deliveries, and storage;
- vii. Details regarding dust mitigation;
- viii. Details of the hours of works and other measures to mitigate the impact of construction on the amenity of the area and safety of the highway network;
- ix. Communication procedures with the LPA and local community regarding key construction issues newsletters, fliers etc;
- x. Details of how surface water quantity and quality will be managed throughout construction;
- xi. Details of the safeguarding measures to deal with the following pollution risks:
 - the use of plant and machinery
 - wheel washing and vehicle wash-down and disposal of resultant dirty water
 - oils/chemicals and materials
 - the use and routing of heavy plant and vehicles
 - the location and form of work and storage areas and compounds
 - the control and removal of spoil and wastes
- xii. Details of safeguarding measures to highway safety to include:
 - A Traffic Management Plan (including signage drawing(s))
 - Routing Plan and vehicle log and means to submit log to the Highway Authority upon request
 - Details of temporary/permanent Traffic Regulation Orders
 - pre-condition photo survey Highway dilapidation survey
 - Number (daily/weekly) and size of delivery vehicles.
 - · Number of staff vehicle movements.

xiii. In addition, the Plan shall provide details of the ecological avoidance, mitigation and protective measures to be implemented before and during the construction phase, including but not necessarily limited to, the following:

- Pre-development species surveys including but not exclusively roosting bats, otter, water vole and birds.
- Phasing plan for habitat creation and landscape works including advanced planting proposals including pre-development provision of TBMS zones A and B and predevelopment provision of hedgerow mitigation/ translocation along Firs Hill A361.
- Identification of ecological protection areas/buffer zones and tree root protection areas and details of physical means of protection, e.g. protection fencing.
- Method statement to include pollution prevention measures for construction of causeway over Lambrok Stream to minimise harm to the watercourse and protected and notable species.
- Working method statements for protected/priority species, such as nesting birds, reptiles, amphibians, roosting bats, otter, water vole, badger and dormice.
- Work schedules for activities with specific timing requirements in order to avoid/reduce potential harm to ecological receptors; including details of when a licensed ecologist and/or ecological clerk of works (ECoW) shall be present on site.
- Key personnel, responsibilities and contact details (including Site Manager and ecologist/ECoW).
- Timeframe for provision of compliance report to the local planning authority; to be completed by the ecologist/ECoW and to include photographic evidence.

There shall be no burning undertaken on site at any time.

Construction and demolition hours shall be limited to 0730 to 1800 hrs Monday to Friday, 0730 to 1300 hrs Saturday and no working on Sundays or Bank Holidays.

The development shall subsequently be implemented in accordance with the approved details of the CEMP.

REASON: To minimise detrimental effects to the neighbouring amenities, the amenities of the area in general, and detriment to the natural environment through the risks of pollution and dangers to highway safety, during the construction phase and in compliance with Core Strategy Policy 62.

INFORMATIVE: PRE CONDITION SURVEY

A photographic pre-condition highway survey to be carried out and copies of pre and post condition survey to be supplied to WC.

The applicant should be informed that the Highway Authority will pursue rectification of any defects identified by the highway condition survey which can be attributed to the site construction traffic under the provision of S59 of the Highways Act.

Prior to the commencement of development, including demolition, ground works/excavation, site clearance, vegetation clearance and boundary treatment works, a Reptile Mitigation and Translocation Strategy shall be submitted to the local planning authority for approval.

REASON: To protect the ecology on the site.

Prior to the start of construction, a Landscape and Ecology Management Plan (LEMP) shall be submitted to and approved in writing by the Local Planning Authority. The LEMP will include long-term objectives and targets, management responsibilities and maintenance schedules for each ecological feature within the development, together with a mechanism for monitoring the success of the management prescriptions, incorporating review and necessary adaptive management in order to attain targets.

The LEMP shall also include details of the legal and funding mechanism(s) by which long-term implementation of the plan will be secured. The LEMP shall be implemented in full and for the lifetime of the development in accordance with the approved details.

REASON:

To ensure the long-term management of landscape and ecological features retained and created by the development, for the benefit of visual amenity and biodiversity for the lifetime of the scheme.

No external lighting shall be installed on site until plans showing the type of light appliance, the height and position of fitting, illumination levels and light spillage have been submitted to and approved in writing by the Local Planning Authority. The plans will be in accordance with the appropriate Environmental Zone standards set out by the Institute of Lighting Engineers in their publication GN01:2011, 'Guidance for the Reduction of Obtrusive Light' (ILP, 2011), and Guidance note GN08-18 "Bats and

artificial lighting in the UK", issued by the Bat Conservation Trust and Institution of Lighting Professionals.

Where light spill has the potential to impact bat habitat, a lighting impact assessment must be submitted with the reserved matter application(s) to demonstrate the requirements of section 8.3 of the Trowbridge Bat Mitigation Strategy (adopted February 2020) are met.

The approved lighting shall be installed and maintained in accordance with the approved details and no additional external lighting shall be installed.

This condition will be discharged when a post-development lighting survey conducted in accordance with section 8.3.4 of the Trowbridge Bat Mitigation Strategy has been submitted to the Local Planning Authority demonstrating compliance with the approved lighting plans, having implemented and retested any necessary remedial measures.

REASON:

In the interests of the amenities of the area, the appearance of the heritage assets on the site, and to minimise unnecessary light spillage above and outside the development site and to ensure lighting meets the requirements of the Trowbridge Bat Mitigation Strategy.

Prior to the commencement of development the buildings referred to as Innox Mills, Innox Place, The Dye House and The Brewery on the Illustrative Masterplan (ref: 1249.P.001) shall be made wind and water tight with protection in place to prevent damage during construction.

REASON: To prevent further decay of the heritage assets on the site.

The buildings referred to as Innox Mills, Innox Place, The Dye House and The Brewery on the Illustrative Masterplan (ref: 1249.P.001) shall be fitted out to a standard capable of occupation in accordance with the following timetable:

- prior to occupation of the 50th dwelling for Innox Place
- prior to occupation of the 100th dwelling for the Brewery
- prior to occupation of the 150th dwelling for the Dye House
- prior to occupation of the 200th Dwelling for Innox Mills

REASON: To ensure the heritage benefits associated with the application are delivered alongside the outline planning consent in the interests of securing the vitality and viability of the heritage assets in the long term.

No development shall commence on each phase of the development (as per the phasing plan (Dwg Ref: 1249.P.005)) above ground floor slab level until details and samples of the new materials have been submitted to and approved in writing by the Local Planning Authority. Development shall be carried out in accordance with the approved details.

REASON: In the interests of the visual amenities of the area and preserving the character, appearance and setting of heritage assets subject to and/or affected by this proposal.

No development shall commence on each phase of the development (as per the phasing plan (Dwg Ref: 1249.P.005) until a sample wall panel/s for all new brick work, not less than 1 metre square, has been constructed on site, inspected and approved in writing by the Local Planning Authority. The panel shall then be left in position for comparison whilst the development is carried out. Development shall be carried out in accordance with the approved sample.

REASON: In the interests of the visual amenities of the area and preserving the character, appearance and setting of heritage assets subject to and/or affected by this proposal.

No development shall commence on each phase of the development (as per the phasing plan (Dwg Ref: 1249.P.005)) until large-scale details of architectural features including parapets, windows, (including elevations and sections of the windows, head, sill and window reveal details), external doors, vents and extracts, rainwater goods have been submitted to and approved in writing by the Local Planning Authority.

REASON: In the interests of the visual amenities of the area and preserving the character, appearance and setting of heritage assets subject to and/or affected by this proposal.

No new signage or wayfinding shall be erected on each phase of the development (as per the phasing plan (Dwg Ref: 1249.P.005)) until details have been submitted to and approved in writing by the Local Planning Authority. Development shall be carried out in accordance with the approved details.

REASON: In the interests of the visual amenities of the area, preserving the character, appearance and setting of heritage assets subject to and/or affected by this proposal, and in the interests of sustainable development.

- No development on each phase of the development (as per the phasing plan (Dwg Ref: 1249.P.005)) shall commence until a scheme of hard and soft landscaping has been submitted to and approved in writing by the Local Planning Authority, the details of which shall include:-
 - a detailed planting specification showing all plant species, supply and planting sizes and planting densities;
 - finished levels and contours:
 - means of enclosure;
 - car park layouts;
 - other vehicle and pedestrian access and circulation areas;
 - all hard and soft surfacing materials;

REASON: To ensure a satisfactory landscaped setting for the development in the interest of visual amenity and the character and appearance of the area.

INFORMATIVE:

The central spine road on the parameter plan (128-005) is situated over a Wessex Water easement. It is shown with limited to no tree planting as a result. There are a

number of ways to successfully integrate tree planting into utility wayleaves which use industry standard best practice. The Trees and Design Action Group (https://www.tdag.org.uk/) is a cross industry organisation that provides detailed guidance on the design of tree pits and tree trenches to successfully integrate them into the urban realm. Of particular use would be their guidance on 'trees in hardscape' (https://www.tdag.org.uk/uploads/4/2/8/0/4280686/tdag_tihl.pdf) along with 'Trees in the

(https://www.tdag.org.uk/uploads/4/2/8/0/4280686/tdag_treestownscape2021.pdf).

The Local Planning Authority would expect any detailed landscaping plans to consider tree planting within this easement in line with the advice above, unless it is demonstrated not to be feasible in consultation with Wessex Water.

- All soft landscaping comprised in the approved details of landscaping shall be carried out in the first planting and seeding season following:
 - a) the first occupation of the building(s) of a particular phase of the development (as per the phasing plan (Dwg Ref: 1249.P.005)); or,
 - b) the completion of each phase of the development (as per the phasing plan (Dwg Ref: 1249.P.005));

whichever is the sooner.

All shrubs, trees and hedge planting shall be maintained free from weeds and shall be protected from damage by vermin and stock. Any trees or plants which, within a period of five years, die, are removed, or become seriously damaged or diseased shall be replaced in the next planting season with others of a similar size and species, unless otherwise agreed in writing by the local planning authority. All hard landscaping for each phase of the development (as per the phasing plan (Dwg Ref: 1249.P.005)) shall be carried out in accordance with the approved details prior to the occupation of any part of that phase or in accordance with a programme to be agreed in writing with the Local Planning Authority.

REASON: To ensure a satisfactory landscaped setting for the development in the interest of visual amenity and the character and appearance of the area.

Prior to the commencement of development, a scheme for the delivery of public art across the site shall be submitted to and approved in writing by the local planning authority. The scheme can comprise but is not limited to, bespoke street furniture, hard surfacing materials and boundary treatments and/or stand-alone art installations, and should be reflective of the history of the site (as indicated in section 7.4 of the Design and Access Statement). The scheme shall also include a programme for delivery which should be set out to ensure public art is delivered in line with each phase of the development. The development shall be carried out in accordance with the approved scheme and programme for delivery.

REASON: To ensure an integrated approach to the delivery of public art across the site in the interests of good design and place-shaping, to enable harmonious treatment of the public realm and to respect the character and setting of the heritage assets on the site.

No development shall commence on site until a final drainage strategy incorporating sustainable drainage details has been submitted to and approved in writing by the

Local Planning Authority. No phase of the development (as set out on the phasing parameters plan ref: 1249.P.005) shall be first occupied until the means of drainage for that phase has been constructed in accordance with the approved strategy.

REASON: To ensure that surface water runoff from the site can be adequately drained with no flooding on site for a 1 in 100 year plus climate change rainfall event and that the flood risk from all sources will be managed without increasing flood risk to the development itself or elsewhere.

With regards to those elements of the application in full form, no development shall commence until a plan is provided demonstrating overland exceedance flow routes overlayed onto the finalised development masterplan. The plan shall include topographical and finished floor levels in order to demonstrate that overland exceedance will be safely managed on-site.

REASON: To minimise the risk to people and property during high return period storm events.

With regards to the elements of the application proposed in full form, no development shall commence until the applicant has submitted calculations which demonstrate that the proposed drainage design provides a sufficient level of water treatment / pollution control for those parking bays that drain to the storage tank and are not designated as permeable paving.

REASON: Based on the masterplans submitted, it appears that some of the proposed parking throughout the development will not be drained via permeable paving and this matter is required to be agreed prior to the commencement of development to prevent pollution of the receiving watercourse.

Notwithstanding the diversion details of the Strategic Wessex Water Sewers crossing the site that are shown on the Proposed Drainage Strategy (ref: 13310-CRH XX-XX-DR-C-5050-P5), no development shall commence until an alternative diversion route, strategy and timetable for implementation is submitted to and agreed in writing by the Local Planning Authority. The details shall include the provisions for access to the infrastructure for maintenance and repair purposes. Development shall be carried out in accordance with the agreed details, strategy and timetable.

REASON: To ensure Wessex Water's existing customers are protected from a loss of service and sewer flooding, to ensure Wessex Water have suitable access arrangements to maintain their infrastructure on site, and to ensure there is no pollution to the River Biss.

- Prior to use commencing in any non-residential building an assessment of the acoustic impact arising from the operation of the use and any externally mounted plant shall be submitted to and approved in writing by the Local Planning Authority. The assessment shall:
 - be undertaken in accordance with BS 4142: 2014+A1:2019; and,
 - include a scheme of attenuation measures to demonstrate the rated level of noise shall be -5dB (LAeg) below typical background (LA90) level at the nearest noise sensitive location.

37

If the precise detail of the scheme, such as specific use or plant specifications, is not known, then likely worst-case scenarios with respect to noise impact on residential premises should be assumed. Development shall be carried out in accordance with the approved details prior to the use commencing.

Background levels are to be taken as a LA90 1 hour and the ambient noise levels shall be expressed as al LAeq 1 hour during the daytime (0700 - 2300) and shall be expressed as an LA90 and LAeq 5 minutes during the night (2300 - 0700) at the boundary of the nearest residential noise-sensitive receptor.

REASON: To ensure the creation/retention of an environment free from intrusive levels of noise and activity in the interests of the amenity of the area.

Prior to use commencing in any non-residential building that requires mechanical air extraction or ventilation systems, a scheme of works for the control and dispersal of any atmospheric emissions from them, including odours, fumes, smoke & other particulates, shall be submitted to and approved in writing by the Local Planning Authority. The works detailed in the approved scheme shall be installed in their entirety before the operation of the use hereby permitted. The equipment shall thereafter be maintained in accordance with the manufacturer's instructions for the lifetime of the development.

The scheme must include full technical details and a risk assessment in accordance with Appendix 2 and 3 respectively of the EMAQ "Control of odour and noise from commercial kitchen exhaust systems" Guidance (Gibson, 2018).

REASON: To ensure the creation/retention of an environment free from intrusive levels of noise and activity in the interests of the amenity of the area.

INFORMATIVE:

In discharging this condition we recommend the applicant ensures that the ventilation system discharges vertically at a height of at least 1m above the heights of any nearby sensitive buildings or uses and not less than 1m above the eaves.

- 40 Prior to occupation of the first non-residential building, a schedule of opening hours for each commercial unit on the site shall be submitted to and approved in writing by the Local Planning Authority. The non-residential uses on the site shall be operated in accordance with the approved schedule of opening hours.
 - REASON: To ensure the creation/retention of an environment free from intrusive levels of noise and activity in the interests of the amenity of the area.
- Deliveries and collections for all non-residential uses on the site shall be restricted to 08:00 21:00 Monday to Sunday (including Bank Holidays). No deliveries or collections shall take place outside of these hours.
 - REASON: To ensure the creation/retention of an environment free from intrusive levels of noise and activity in the interests of the amenity of the area.
- No development shall commence on site until an Acoustic Design Scheme for the protection of the proposed dwellings from road traffic noise, railway noise and ground borne vibration is submitted to and approved in writing by the Local Planning Authority. The Acoustic Design Scheme shall use Good Acoustic Design (in

accordance with the Professional Practice Guidance: Planning and Noise New Residential Development (May 2017 or later versions)) to achieve the following noise limits:

- a) bedrooms shall achieve an 8-hour LAeq (23:00 to 07:00) of 30dB(A) and an LAmax.F of 45dB
- b) living rooms and dining rooms shall achieve a 16-hour LAeq (07:00 to 23:00) of 35dB(A)
- c) external noise levels within private external amenity spaces shall not exceed 55 dB LAeq,16hr (0700 2300)

The details as approved shall be implemented prior to occupation of the development and thereafter be permanently retained. For the avoidance of doubt, using closed windows to achieve the internal noise level target shall only be considered once all other good acoustic design acoustic mitigation measures have been utilised. Should windows need to be closed to meet the noise criteria above full details of the ventilation scheme will be included with the assessment.

A post completion report, prepared by the acoustic consultancy who designed the Acoustic Design Scheme or other suitably qualified expert, shall be submitted to the LPA to a timetable as detailed within the approved Acoustic Design Scheme to confirm compliance with the approved scheme and approved in writing by the LPA. Any additional steps required to achieve compliance shall be taken, as necessary. The report shall provide evidence that the approved Acoustic Design Scheme has been fully implemented.

REASON: To ensure the creation/retention of an environment free from intrusive levels of noise and activity in the interests of the amenity of the area.

INFORMATIVE:

A good acoustic design process should be followed to ensure that the internal noise criteria are achieved with windows open. Using closed windows to achieve the internal noise level target shall only be considered once all other good acoustic design acoustic mitigation measures have been utilised. When relying on closed windows to meet the internal guide values, there needs to be an appropriate method of ventilation that does not compromise the façade insulation or the resulting internal ambient noise level.

Notwithstanding the submitted details, no works shall commence on site until details of the Railway Station access road have been submitted to and approved by the Local Planning Authority. The road shall be no less than 6.5m wide with segregated footway/cycleway provision as necessary in broad compliance with the 'main road' detail within the submitted masterplan. The details shall include full construction and geometric details including vehicle swept path analysis for a 11.3m refuse truck and Coach Rail Replacement. Prior to occupation of the first dwelling unit served from the road, the road shall be completed in all respects with the approved details up to the site boundary with the railway station and maintained as such thereafter.

REASON: To ensure satisfactory and safe vehicular access is provided to the railway station in the interests of highway safety, highway capacity enhancement and in compliance with Core Strategy Policy 60, 61 and 62.

Prior to commencement of development full design and construction details of the proposed vehicular access shall be provided to and approved by the local planning authority. Prior to first occupation, the access shall be completed in all respects in accordance with the approved details and maintained as such thereafter.

REASON: To ensure a safe and sufficient vehicular access is provided in the interests of highway safety and in compliance with Core Strategy Policy 60, 61 and 62.

Prior to commencement of works a walking and cycling movement framework plan shall be submitted to and approved by the Local Planning Authority. The walking and cycling movement framework plan shall include full details of route design, construction and material treatment, with all cycle and pedestrian routes complying with current national and local guidance as appropriate. The walking and cycling movement framework plan shall consider the treatment, alignment and diversion as necessary of on-site Public Rights of Way and any necessary connectivity works to external networks, including the railway station. All routes shall designed to accommodate all abilities, with change of level, including steep ramps or steps avoided unless agreed by the Local Planning Authority. The walking and cycling movement routes, as identified in the approved pan, shall be completed in all respects in accordance with the approved plan and maintained as such thereafter.

REASON: To ensure safe and convenient walking and cycling routes to the site are provided in the interests of highway safety and sustainability in compliance with Core Strategy Policy 60, 61 and 62.

Notwithstanding the submitted detail, no works shall commence on site until a strategy for Electric Vehicle charging points has been submitted to and approved by the Local Planning Authority. The strategy shall seek to avoid delivering dwellings that may not be directly served by a charging point. Prior to first occupation of each individual dwelling unit allocated a charging point, the dwellings charging point shall be made operational and ready for use.

REASON: In the interests of mitigating the impact of the development on the environment in accordance with Core Policy 60(vi).

Prior to commencement of development a phasing and specification plan for a Mobility Hub shall be submitted to and approved by the Local Planning Authority. The Mobility Hub shall include as a minimum real time information for bus and rail transit, cycle parking including electric cycle charging points, electric vehicle fast and rapid charging points and car share parking bay. The Mobility Hub shall be completed in all respects in accordance with the approved specification and delivered in full in accordance with the approved phasing plan.

REASON: to ensure that a Mobility Hub is delivered in a timely manner to maximise the use of sustainable travel modes in compliance with Core Strategy Policy 60, 61 and 62.

Prior to first occupation of the first residential dwelling, a Residential Travel Plan, in broad compliance with the Framework Travel Plan shall be submitted to and approved by the Local Planning Authority. The Travel Plan shall include measures to reduce vehicle trips by residents and these shall include but not be exclusive to Green Travel Vouchers, travel information, offer of personal travel planning, the employment

of a Travel Plan Coordinator and the monitoring of travel arrangements through agreed survey methods on every anniversary of first occupation, up to and including the fifth anniversary providing agreed travel targets are met – additional surveys and measures may be required. Survey methods shall include but not be exclusive to the provision of Permanent Automated Traffic Counters at the vehicle access and pedestrian cycle counters at pedestrian and cyclist access points. All survey materials to be provided to the Council within two calendar months of each anniversary, with a summary of success or failure to hit agreed targets and all proposed remedial measures to be implemented against and agreed programme.

REASON: In the interests of road safety and reducing vehicular traffic to the development.

Prior to first occupation of the first employment unit, an Employment Travel Plan, in broad compliance with the Framework Travel Plan shall be submitted to and approved by the Local Planning Authority. The Travel Plan shall include measures to reduce vehicle trips by employees of the site and these shall include travel information, offer of personal travel planning, the employment of a Travel Plan Coordinator and the monitoring of travel arrangements through agreed survey methods on every anniversary of first occupation, up to and including the fifth anniversary providing agreed travel targets are met – additional surveys and measures may be required. All survey materials to be provided to the Council within two calendar months of each anniversary, with a summary of success or failure to hit agreed targets and all proposed remedial measures to be implemented against and agreed programme.

REASON: In the interests of road safety and reducing vehicular traffic to the development.

Listed Building Consent Conditions

1. The works for which Listed Building Consent is hereby granted shall be begun before the expiration of three years from the date of this consent.

REASON: To comply with the provisions of Section 18 of the Planning (Listed Buildings and Conservation Areas) Act 1990 as amended by the Planning and Compulsory Purchase Act 2004.

- 2. The development hereby permitted shall be carried out in accordance with the following approved plans:
 - Dwg Ref: Site Location Plan: 1249-E-001
 - Dwg Ref: Demolition Plan: 1249/E/003
 - Dwg Ref: Boundaries for the Application: 12149.E.002
 - Dwg Ref: 1249.2.IMW.01 Innox Mills Works Ground Floor Plan
 - Dwg Ref: 1249.2.IMW.02 Innox Mills Works First Floor Plan
 - Dwg Ref: 1249.2.IMW.03 Innox Mills Works Second Floor Plan
 - Dwg Ref: 1249.2.IMW.04 Innox Mills Works Third Floor Plan
 - Dwg Ref: 1249.2.IMW.05 Innox Mills Works Elevations
 - Dwg Ref: 1249.3.IPW.01 Innox Place Works Ground Floor Plan

- Dwg Ref: 1249.3.IPW.02 Innox Place Works First Floor Plan
- Dwg Ref: 1249.3.IPW.03 Innox Place Works Second Floor Plan
- Dwg Ref: 1249.3.IPW.04 Innox Place Works Elevations
- Dwg Ref: 1249.HT.OC.100 Old Chapel Floor Plans
- Dwg Ref: 1249.HT.OC.200 Old Chapel Proposed Elevations

REASON: For the avoidance of doubt and in the interests of proper planning.